THE	GAS	ACT	1986

AND

THE ACQUISITION OF LAND ACT 1981

THE NATIONAL GRID GAS PLC (WESTERN GAS NETWORK PROJECT) COMPULSORY PURCHASE ORDER 2022

STATEMENT OF REASONS

Contents

1	INTRODUCTION	1
2	POWERS UNDER WHICH THE ORDER IS MADE	1
3	NEED FOR THE PROJECT	2
4	DEVELOPMENT OF THE PROJECT AND ALTERNATIVES	
5	DESCRIPTION OF THE PROJECT	18
6	OVERVIEW OF THE ORDER LAND	23
7	LAND AND NEW RIGHTS TO BE ACQUIRED	23
8	APPROACH TO ACQUISITION BY AGREEMENT	25
9	CONSENTS REQUIRED FOR THE PROJECT	
10	SPECIAL CONSIDERATIONS	28
11	DELIVERY AND RESOURCES	30
12	HUMAN RIGHTS CONSIDERATIONS AND THE EQUALITY ACT	31
13	STATEMENT JUSTIFYING EXTENT OF SCHEME TO BE DISREGARDED FOR T PURPOSES OF ASSESSING COMPENSATION IN THE 'NO-SCHEME WORLD'.	33
14	VIEWS OF GOVERNMENT DEPARTMENTS	
15	CONCLUSION	
16	FURTHER INFORMATION	35
17	LIST OF DOCUMENTS	37

1. **INTRODUCTION**

- 1.1 This document is the Statement of Reasons of National Grid Gas Plc ("NGG") prepared in connection with the National Grid Gas Plc (Western Gas Network Project) Compulsory Purchase Order 2022 ("**the Order**") which was made by NGG on 20 October 2022.
- 1.2 If confirmed by the Secretary of State for Business, Energy and Industrial Strategy, the Order will authorise NGG to purchase compulsorily the land and new rights in land required for the construction and operation of a new 9km section of gas pipeline between Wormington (Gloucestershire) and Honeybourne (Worcestershire); a new 2km section of gas pipeline in Churchover (Warwickshire); works to facilitate pressure uprating of the existing gas pipeline between Felindre (Swansea) and Three Cocks (Powys) and Cilfrew (Neath Port Talbot); and associated works to existing above ground installations ("the Project"), for which NGG has a Gas Transporter Licence (please see section 2 below for more information).
- 1.3 The Order was made pursuant to section 9 of and schedule 3 to the Gas Act 1986 ("the 1986 Act") and having regard to the Department for Housing, Communities and Local Government's Guidance on Compulsory Purchase process and The Crichel Down Rules (July 2019) ("the CPO Guidance").
- 1.4 This Statement sets out NGG's justification for promoting the Order and explains why, in NGG's opinion, there is a compelling case in the public interest for compulsory purchase powers to be confirmed. This Statement is not intended to constitute the Statement of Case that NGG will be required to prepare in accordance with the Compulsory Purchase (Inquiries Procedure) Rules 2007 in the event of an inquiry into the Order.
- 1.5 In this Statement, the land which is the subject of compulsory purchase powers is referred to as the "Order Land". The Order Land is described in section 6 of this Statement and is shown coloured pink (freehold acquisition) and light blue, dark blue, green, purple, yellow, orange, brown and single-hatched red (acquisition of 'packages' of rights) on maps which form part of the Order ("Order Maps"). There are also a number of instances where two rights 'packages' are proposed to be acquired over the same plot of land in the Order and these are shown by hatching one colour over another, as further detailed in paragraph 5.14 below and illustrated in the key/legend to the Order Maps.
- 1.6 The Order also contains a Schedule of Interests which identifies those persons with an interest in land affected by the Order.

2. **POWERS UNDER WHICH THE ORDER IS MADE**

- 2.1 The Order is made under section 9 of and schedule 3 to the 1986 Act.
- 2.2 Section 9 of the 1986 Act sets out that the powers in schedule 3 (which provides for the compulsory purchase of land) have effect in relation to the holder of a gas transporter licence.
- 2.3 Paragraph 1(1) of Schedule 3 of the 1986 Act provides that:
 - "The Secretary of State, after consultation with the Director¹, may authorise a gas transporter to purchase compulsorily any land."
- 2.4 Paragraph 1(2) of schedule 3 to the 1986 Act confirms that "Land" includes any right over land, and that the Secretary of State's power includes power to authorise the acquisition of rights over land by creating new rights, as well as acquiring existing ones. This includes

References to the Director General of Gas Supply ("the Director") shall be read as references to the Gas and Electricity Markets Authority ("the Authority") (20.12.2000) by virtue of the Utilities Act 2000 (c. 27), s. 3(2); S.I. 2000/3343, art. 2, Sch.

the creation of rights equivalent to an easement and "restrictive rights", akin to a restrictive covenant.

- 2.5 NGG holds a Gas Transporter Licence ("**Licence**") granted by the Authority under section 7 of the 1986 Act.
- 2.6 NGG may therefore be authorised to purchase compulsorily land and/or rights required to enable NGG to carry on the activities authorised by its Licence, and all of the land and the rights in land proposed to be acquired under the Order are needed for those purposes.
- 2.7 The overriding test with which the Secretary of State must be satisfied in order to confirm the Order is whether there is a compelling case in the public interest to justify the proposed interference with the private rights of those who have interests in the Order Land (paragraph 12 of the General Overview of the CPO Guidance).
- 2.8 There are a number of general considerations set out in the CPO Guidance that NGG needs to demonstrate to the satisfaction of the Secretary of State:
 - 2.8.1 that NGG has a clear idea of how it intends to use the land (or rights over land) which it is proposing to acquire (paragraph 13 of the General Overview of the CPO Guidance);
 - 2.8.2 that NGG has taken reasonable steps to acquire all of the land and rights included in the Order by agreement (paragraph 2 of the General Overview of the CPO Guidance);
 - 2.8.3 that the Project is unlikely to be blocked by any physical or legal impediments to implementation. These include:
 - 2.8.3.1 the programming of any infrastructure accommodation works or remedial work which may be required; and
 - 2.8.3.2 any need for planning permission or other consent or licence (paragraph 15 of the General Overview of the CPO Guidance)
 - 2.8.4 that all the necessary resources are likely to be available within a reasonable time-scale (paragraph 13 of the General Overview of the CPO Guidance); and
 - 2.8.5 that funding is available now or will be available early in the process for both acquiring the necessary land/rights over land and constructing the Project (paragraph 14 of the General Overview of the CPO Guidance).
- 2.9 Additional tests must be satisfied where special kinds of land are proposed to be acquired.
- 2.10 The above tests for compulsory purchase powers are addressed in section 15 below.

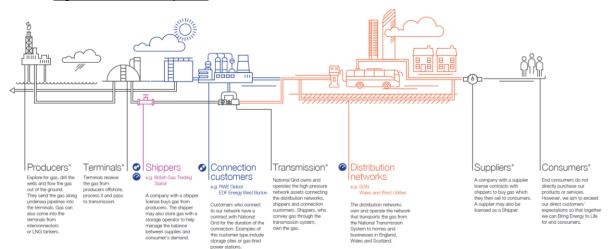
3. **NEED FOR THE PROJECT**

Role of NGG in the gas 'ecosystem'

- 3.1 Although Great Britain is in the process of transitioning to a low carbon economy, gas is still an important source of energy which provides more than 80% of Britain's homes and businesses with a secure and reliable source of heat/power.
- 3.2 Gas is supplied from a variety of sources, including the UK Continental Shelf, Norway, Liquified Natural Gas ("LNG") Imports, European Interconnectors and storage. A single gas market serves the whole of Great Britain, and in this competitive, wholesale market, gas shippers and suppliers trade gas on a daily basis and supply it to end customers/consumers.

3.3 Great Britain's gas 'ecosystem' is illustrated in Figure 1 and explained in more detail below:

Figure 1 - Gas Ecosystem



- 3.4 The National Transmission System ("NTS") is a high-pressure gas network which transports bulk supplies of gas throughout Great Britain. NGG own and operate the gas NTS, and are responsible for ensuring that gas is transported safely and efficiently from where it's brought into the country to the places it's consumed, balancing supply and demand day-to-day.
- 3.5 The development of the NTS began in the 1960s and incremental changes have subsequently been made to meet increasing customer demand and to connect to new supply sources and interconnectors with other transmission systems. The NTS currently comprises around 8000km of buried pipeline, along with various associated facilities.
- 3.6 As a licenced gas transporter NGG does not own the gas transported within the NTS; it owns the NTS itself.
- 3.7 Gas shippers are licenced companies that arrange for the transportation of gas from producers, via terminals, to suppliers. Shippers can acquire 'capacity' which gives them an entitlement to flow gas onto the NTS.
- 3.8 Milford Haven Aggregate System Entry Point (ASEP) is a LNG entry terminal in South Wales, comprising two sub terminals, one owned by Dragon LNG and the other by South Hook LNG. In the context of the gas 'ecosystem' the sub-terminal owned and operated by South Hook LNG is a Terminal and will hereafter be referred to as 'South Hook Terminal'.

NGG's statutory duties

- 3.9 NGG has an overarching statutory obligation under section 9 of the 1986 Act to develop and maintain an efficient and economical pipeline system for the conveyance of gas (i.e. the NTS), and to comply, so far as it is economical to do so, with any reasonable request by gas shippers to connect and convey gas to that system. This section also places an obligation on NGG to facilitate competition in the supply of gas.
- 3.10 As the holder of a gas transporter licence under section 7 of the 1986 Act (i.e. the Licence), NGG is also required to comply with a number of standard, special and standard special licence conditions which form a framework for its role as developer and operator of the NTS.
- 3.11 There are a number of Licence conditions that determine NGG's obligations to deal with requests for NTS capacity, produce methodology statements that define capacity processes

supporting NGG duties and set requirements for the release of obligated capacity. These conditions are:

- Special Condition 9.13- Capacity Requests, Baseline Capacity and Capacity Substitution
- Special Condition 9.17- Entry Capacity and Exit Capacity obligations and methodology statements.
- <u>Special Condition 9.18-</u> Methodology to determine the release of Entry Capacity and Exit Capacity volumes
- 3.12 NGG must follow the approved capacity methodologies and framework obligations in a nondiscriminatory manner, and release capacity where these processes determine it.

Policy support for reinforcement and development of gas infrastructure

- 3.13 The UK Government recognises the importance of new energy developments and has published a series of National Policy Statements ("NPS") which set out national policy for nationally significant energy infrastructure recognising that providing affordable, reliable and sustainable energy is a key issue in UK Government policy. Although applying strictly to those projects falling within the definition of Nationally Significant Infrastructure Projects ("NSIPs"), the NPSs may also be a material consideration for projects progressed under the Town and Country Planning Act 1990 (as amended).
- 3.14 For the Project, the NPS for Energy (NPS EN-1), and the NPS for Gas Supply Infrastructure and Gas and Oil Pipelines (NPS EN-4), are considered to be material considerations.
- 3.15 The Overarching NPS for Energy (EN-1) explicitly recognises that the "UK is highly dependent on natural gas" and that "gas will continue to play an important part in the UK's fuel mix for many years to come" (paragraph 3.8.1). Paragraph 3.8.45 states that "Great Britain's gas supply infrastructure must, amongst other things, be sufficient to:
 - meet 'peak' demand. This is a much more demanding requirement than meeting annual demand. Gas market participants may aim to have some "redundancy" in their supply arrangements, above the minimum amount to meet peaks, to manage the risk that other capacity may not be available (for example, if undergoing maintenance);
 - allow for a sustained delivery of large volumes of gas, for example, due to the need to be prepared to meet demand over a particularly cold winter;
 - provide access to the most competitive gas supplies".
- 3.16 Paragraph 3.8.7 goes on to explain that "Great Britain needs a diverse mix of gas storage and supply infrastructure (including gas import pipelines and terminals) to respond effectively in future to the large daily and seasonal changes in demand, and to provide endurance capacity during a cold winter" while paragraph 3.6.2 explains the important role that gas plays in the electricity sector and mentions specifically the LNG facilities at Milford Haven, which include the South Hook Terminal:

"Fossil fuel generating stations contribute to security of energy supply by using fuel from a variety of suppliers and operating flexibly. Gas will continue to play an important role in the electricity sector – providing vital flexibility to support an increasing amount of low-carbon generation and to maintain security of supply. The UK gas market has diversified its sources of supply of gas in recent years, so that as the UK becomes more import dependent, companies supplying the market are not reliant on one source of supply. This protects the UK market from disruptions to supply. UK natural gas supplies come from the producing fields on the UK Continental Shelf, by pipeline direct from Norway, and from continental Europe through links to Belgium and the Netherlands. Liquefied natural gas (LNG) is imported by tanker, supported by ongoing investment in LNG facilities such as those on the Isle of Grain and at Milford Haven."

- 3.17 Paragraph 3.8.9 recognises that "As UKCS production declines, a range of infrastructure is likely to be required:
 - new import infrastructure, both in terms of conventional import pipelines, gas reception facilities and LNG import facilities. These will be necessary in order to provide import capacity for the increasingly import-dependent UK gas market; and
 - increased gas storage capacity, whether for gaseous gas in underground storage facilities, or as LNG in tanks above ground, is required to provide close-to-market 'swing supply' to help meet peak demand. Demand varies considerably throughout the day and it is necessary for some sources to be close to the market so that gas is quickly available. Gas supply infrastructure will also need to keep pace with any changes in the regional demand for gas across the UK which may change due to changes in location of population and/or commercial or industrial demand".
- 3.18 Paragraph 3.8.11 states that "Gas import capacity gives access to annual flows of gas (substituting for the declining annual production of indigenous gas), while over-sized gas import capacity can also help to provide supply-side flexibility (substituting for the reducing "swing-capability" of indigenous production)" while paragraph 3.8.13 acknowledges that "There is no "right" way to balance the GB gas market there are indigenous supplies, imports by pipe-line, imports by LNG, or storage (whether long, medium or short range). The appropriate portfolio of supply sources, and the implications for gas supply infrastructure, are quintessentially commercial decisions for the various gas market participants (and potentially a source of commercial advantage for them). A great strength of the British gas market is the way that separate commercial decisions, by a number of separate companies, contribute to the overall diversity of our gas supply, promoting secure supplies at competitive prices."
- 3.19 The NPS for Gas Supply Infrastructure and Gas and Oil Pipelines (EN-4) also recognises at para. 1.1.1 that "The efficient import, storage and transmission of natural gas and oil products is crucial to meeting our energy needs during the transition to a low carbon economy. We cannot achieve national objectives relating to security of supply without enabling investment in new infrastructure".
- 3.20 The Government has published, and has been consulting on, a draft replacement for current NPS EN-1.
- Paragraph 3.4.4 of the draft replacement EN-1 recognises that "While the Energy White Paper signals a decisive shift away from unabated natural gas to clean energy, this transformation cannot be instantaneous without jeopardising a secure, reliable, and affordable energy system" while paragraph 3.3.5 also acknowledges that "electricity generated from unabated natural gas will continue to be needed during the transition to net zero while we develop and deploy the low carbon alternatives that can replicate its role in the electricity system. This will ensure that the system remains reliable and affordable". Paragraph 3.3.6 states that "Although the expectation is that low carbon alternatives will be able to replicate the role of natural gas in the electricity system over time, some natural gas-fired generation without CCS, running very infrequently, may still be needed for affordable reliability even in 2050 but this can still be net zero consistent if the emissions from their use are balanced by negative emissions from GHG Removal technologies."
- 3.22 Paragraph 3.4.1 explains that "Gaseous fuels have a key role in the UK energy landscape, accounting for around 38% of primary energy demand in 2019. They are used in the domestic sector for heating and cooking; in the industrial sector, as a source of energy and as a feedstock and, in the power generation sector, as a reliable source of flexible generating capacity. In this section gas, unless otherwise specified, includes natural gas, biomethane and hydrogen."
- 3.23 Paragraph 3.4.2 continues to explain that "We need a diverse mix of gas supply infrastructure including pipelines, storage and reception facilities in order to meet our energy objectives. Our gas infrastructure must, amongst other things, be sufficient to:

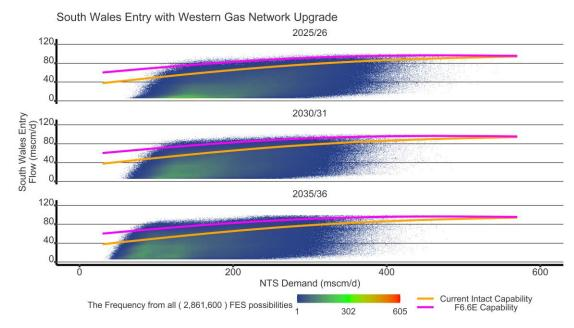
- meet 'peak' demand for gas. Gas market participants may aim to have some "redundancy" in their supply arrangements, above the minimum amount to meet peaks, to manage the risk that other capacity may not be available (for example, where undergoing maintenance)
- allow for a sustained delivery of large volumes of gas, for example, demand over a particularly cold winter
- provide access to the most competitive gas supplies. Because the price of gas sources will vary over time, this leads to some redundancy in gas supply infrastructure. Market participants may therefore see distinct value in having access to gas from different sources imports by pipeline, imports as LNG, and gas from storage (especially close-to-market)"
- 3.24 Paragraph 3.4.7 notes that "As UKCS production declines, and reliance on imports increases, the availability of necessary gas infrastructure will be needed to reduce the potential for supply shortfalls or price risks to consumers. This includes having the necessary import infrastructure in place, both in terms of gas reception facilities and LNG import facilities. It also includes having adequate gas storage capacity to provide close-to-market 'swing supply' to help meet peak demand." while paragraph 4.4.8 acknowledges that "Gas supply infrastructure, including pipelines, will also need to keep pace with any changes in the regional demand for gas across the UK which may vary due to changes in location of population, commercial or industrial demand, and overall strategies adopted to achieve our net zero target."
- 3.25 Echoing draft replacement EN-1, paragraph 1.1.1 of the draft replacement NPS EN-4 explains that "The efficient import, storage, and transmission of gas and oil products remains crucial to meeting our energy objectives. This reflects the ongoing need for oil and unabated gas during the transition to a net zero economy for heating, cooking, electricity and transport, and the production of many everyday essentials like medicines, plastics, cosmetics and household appliances. This will enable secure, reliable, and affordable supplies of energy as we develop the means to address the carbon dioxide and other greenhouse gases associated with their use, including the development of low carbon alternatives."
- 3.26 Development of the Project is therefore in line with the Government's current and draft replacement NPS EN-1 and EN-4.

Need for the Project

- 3.27 South Hook LNG (**"SHLNG**") own and operate the South Hook Terminal. SHLNG intends to install an additional Submerged Combustion Vaporiser and High Pressure Send Out Pump within the South Hook Terminal which will increase the Maximum Sustainable Daily Rate (MSDR) (i.e. the amount of gas that can be consistently flowed taking account of reliability, availability and maintenance schedules of key equipment).
- 3.28 Given the additional gas flows on to the NTS from the South Hook Terminal, South Hook Gas Company Limited ("SHGCL"), the shipper, submitted a Planning and Advanced Reservation of Capacity Agreement (PARCA) application to NGG, to reserve capacity for 163 GWh/d of gas (approximately 15 million cubic metres per day) to enter the NTS. (A PARCA is a bilateral contract that allows long-term NTS entry capacity to be reserved for a customer while they develop their project before they buy that reserved capacity.)
- 3.29 As explained above, NGG's duties under the 1986 Act require it to develop and maintain an efficient and economical pipeline system for the conveyance of gas, and to comply, so far as it is economical to do so, with any reasonable request by gas shippers to connect and convey gas to that system (i.e. PARCA requests).
- 3.30 SHGCL's PARCA was considered in the context of Future Energy Scenarios (see paragraph 3.32 below), NGG's legal duties and obligations, and the capability of the existing NTS. The alternative solutions considered by NGG by way of a Strategic Options Appraisal (including

capacity substitution, contractual solutions and physical investment in/reinforcement of the NTS) are explained in detail in section 4 below.

- 3.31 An analysis of gas flows around the NTS showed that the additional gas coming from the South Hook Terminal could only be accommodated under some flow conditions. Restrictions to gas flow would occur at other times due to constraints on the existing NTS infrastructure principally between Tirley (Gloucestershire) and Honeybourne (Worcestershire), and near Churchover compressor station (Warwickshire), but also on an existing pipeline in South Wales (Feeder 28 Felindre to Three Cocks and Felindre to Cilfrew).
- The existing capability of the NTS is shown on the below charts as an orange line. Blue dots on the charts are forecast days from National Grid's 'Future Energy Scenarios' (FES), with additional capacity released to SHLNG. (FES is produced by the National Grid Electricity System Operator (ESO) and outlines a range of different, credible pathways for the future of energy between now and 2050, looking at ways to decarbonise the energy system as we strive towards the 2050 target².) Where blue dots are above the orange line, forecast flows exceed NTS capability. In these circumstances, the Gas System Operator (GSO) would be required to take commercial action to balance the system, incurring costs known as constraint costs i.e. compensation payments made to those who have secured capacity to flow a certain amount of gas on the NTS but are not able to flow it all because the NTS has insufficient capability. The volume of dots above the orange line, and extent to which they are above the line, represents an unacceptable constraint cost risk which would ultimately be passed onto the end consumer through regulatory mechanisms.



- 3.33 Physical investment in the NTS effectively moves the line/curve on the graph upwards, resulting in less blue dots above the line. Therefore, GSO will have to take commercial action on fewer days and will incur less cost. There is theoretically no limit to the extent to which physical capability can be increased, but the investment required to move the capability line above all blue dots would be disproportionate to the cost incurred when taking commercial actions. The pink line on the graph represents capability after implementing the Project and is the most economic and efficient balance between capital cost of physical investment in the NTS and residual commercial exposure.
- 3.34 As such there is a need to reinforce the existing NTS to meet the SHGCL PARCA requirement. As noted above, a Strategic Options Appraisal was undertaken which identified and considered a range of possible solutions and is explained in more detail in section 4 below.

7

² https://www.nationalgrideso.com/future-energy/future-energy-scenarios

4. DEVELOPMENT OF THE PROJECT AND ALTERNATIVES

- 4.1 In order to assess potential alternative options available to address the shortfall in capability of the NTS to accept gas from the South Hook Terminal, NGG carried out a Strategic Options Appraisal in accordance with its options appraisal guidance 'National Grid Our Approach to Options Appraisal 2012' which is a robust and transparent process used to compare options/alternatives and to assess the positive and negative effects they may have across a wide range of criteria including environmental, socio-economic, technical and cost factors.
- 4.2 NGG considered the widest range of options which could meet its operational requirements and accommodate SHGCL's PARCA for increased capacity, irrespective of an initial view of their viability and produced a Strategic Options Report setting out its findings.
- 4.3 In taking forward the preparation of a Strategic Options Report, NGG's Stakeholder, Community and Amenity Policy (SCA Policy)³ sets out how the company will meet the duties to the environment placed upon it. These commitments include:
 - 4.3.1 only seeking to build new pipelines, compressor stations, pressure reduction installations and other above ground gas installations where the existing transmission infrastructure cannot be upgraded technically or economically to meet transmission security standards;
 - 4.3.2 where new infrastructure is required, seek to avoid areas nationally or internationally designated for their landscape, wildlife or cultural significance; and
 - 4.3.3 reducing the effects of new infrastructure on other sites valued for their amenity.
- 4.4 The SCA Policy also refers to methods to assess the environmental impacts of proposals and identify appropriate mitigation and/or offsetting measures.
- 4.5 NGG generally considers options to be preferable if:
 - 4.5.1 they are shorter, compared with longer routes;
 - 4.5.2 they are financially less expensive or more cost beneficial;
 - 4.5.3 they avoid, reduce or mitigate environmental and / or socio-economic impacts; or
 - 4.5.4 they are less technically complex or enhance system resilience or flexibility.
- 4.6 Further guidance that relates to the development of new gas infrastructure that informed the Strategic Options Report is provided in:
 - 4.6.1 The Transmission Planning Code (TPC) of 201913. This is a document published by National Grid in accordance with Special Condition 7B of National Grid's Gas Transporter Licence (the Licence). The TPC describes the methodology to determine the physical capability of the system that National Grid must comply with in planning and developing the NTS.
 - 4.6.2 TD/1 Edition 5 July 2016. A document produced by the Institute of Gas Engineers & Managers for 'Steel pipelines and associated installations for high pressure gas transmission'. This provides the standard for the design, construction, inspection, testing, operation and maintenance of pipelines and

8

³ https://www.nationalgrid.com/electricity-transmission/document/81026/download

associated infrastructure at the time of preparation of the Strategic Options Report.

- 4.7 The Strategic Options Report considered whether the requested capacity could be delivered through, or by a combination of, the following mechanisms and measures:
 - 4.7.1 <u>Commercial Mechanisms</u>- Various of these are available to NGG to seek to either constrain or boost supply and demand, although there are limitations on the extent of the network over which these mechanisms are effective:
 - 4.7.1.1 Capacity substitution involves achieving the additional capacity by replacing existing capacity- typically if a supply is known to be terminating, or could be terminated, at some future date. Capacity substitution cannot be used in the present case because when assessing potential capacity substitutions, the objective is to avoid incremental increase in risk and NGG will not propose substitution where this is the case. This overriding methodology principle, followed when determining not to substitute capacity to the Milford Haven ASEP (South Hook Terminal), is contained in paragraph 72 of the Entry Capacity Substitution Methodology (ECS)4. Substitution to the Milford Haven ASEP (South Hook Terminal) from any other entry point would result in an increased risk of a constraint on the network. The PARCA Phase 1 Report Need Case included an initial capability assessment that highlighted that the existing NTS is not capable of accommodating the entry capacity being requested by SHGCL at any demand level. With the existing NTS being "constrained" substitution of another donor site has been discounted.
 - 4.7.1.2 Contractual solutions may involve either utilising existing commercial tools to manage shortfalls in capability or designing new ones. They typically take the form of bi-lateral contract arrangements at either entry or exit points that can be used to manage network flows. For example, a 'turn-up' or 'turn-down' contract could be negotiated to either increase or reduce the level of supply or demand at specific points on the network. These types of solutions were considered as part of the strategic optioneering process as a full or partial alternative to investing in additional assets, but cannot be used in the present case due to the scale, cost, frequency of use and availability that would be required to manage the network risk and provide the capacity requested in an economical and efficient manner.
 - 4.7.2 <u>System Management</u>- The amount of gas within the system at any time is known as 'linepack' and is provided by raising pressures above minimum supply pressures. This provides some inherent buffering to respond to fluctuating levels of supply and demand across the system, whilst ensuring that gas pressures are maintained above agreed minimum supply levels.
 - 4.7.3 Modification of Existing Infrastructure by Uprating of Operational Pressures The NTS operates at a range of pressures between approximately 25barg and 94barg with some NTS pipelines operating at lower pressures than their capability would allow. System modelling has shown that a substantial contribution to the additional capacity needed can be achieved by operation of some sections of pipeline at higher pressures, referred to as uprating. As pressure is increased by uprating there may be a requirement (subject to risk assessments) for pipeline diversions, pipeline strengthening or additional

-

⁴ https://www.nationalgrid.com/uk/gas-transmission/document/136131/download

pipeline protection (e.g. through use of concrete slabs laid above the pipelines to prevent impact) to ensure safety standards continue to be met.

- 4.7.4 <u>Additional Infrastructure & other measures</u>- Achieving additional capacity by the construction of new infrastructure provides the final means of potentially meeting the reserved capacity. Various approaches exist:
 - 4.7.4.1 Construction of new buried pipelines (with associated infrastructure such as sites or equipment for compression and Above Ground Installations)- this provides one solution to moving more gas past the constraint areas either to new markets or to connect elsewhere on the NTS. Options may include onshore pipeline, offshore pipeline and combinations of these. (Above ground onshore pipelines provide an alternative to buried pipelines.)
 - 4.7.4.2 Compression- Where equipment is used to increase pressure and flow rates within existing pipeline infrastructure.
 - 4.7.4.3 The use of other transport modes (ship, road or rail) to transport LNG to other locations- LNG requires 1/600th the storage volume of natural gas at standard atmospheric pressure so represents significantly lower volume than even highly compressed natural gas. This lower volume reduces the number of movements required and increases feasibility of transporting large quantities of LNG compared with transporting compressed natural gas.
- 4.7.5 <u>Storage-</u> A facility to hold the gas at an entry point or elsewhere on the NTS to provide a means to distribute flows from periods of constraint to periods when flow capacity may be available. Storage may be as LNG or compressed natural gas (CNG).
- 4.8 Using combinations of the above mechanisms and measures, a comprehensive 'long list' of potential strategic options (identified before consideration of factors such as capital cost or practicality at this initial stage) was developed to consider alternative means to achieve the PARCA entry capacity. That long list was then reviewed against technical filters to discount those that fell outside the scope of NGG's licenced activities, did not achieve the gas flows or programme needed to meet the PARCA, or were limited by other factors. The remaining options were then considered against a benefit filter. This removed options which facilitated the release of the requested NTS entry capacity but which did not offer any material benefit over other options, or may have performed very poorly in another aspect.
- 4.9 In summary the application of filters discounted the following options for the reasons noted below:
 - 4.9.1 Do Nothing

Discounted because it does not comply with NGG's legal duties under the 1986 Act to develop and maintain an efficient and economical pipeline system for the conveyance of gas (i.e. the NTS), and to comply, so far as it is economical to do so, with any reasonable request by gas shippers to connect and convey gas to that system.

4.9.2 Use of Commercial and System Management Mechanisms

Discounted because they do not provide a mechanism to consistently respond to the NTS entry capacity in an efficient or economic manner.

4.9.3 New Demand Customer (e.g. major new user of gas)

Discounted because NGG is not allowed, by its Licence, to generate demand itself and is not aware of any new consumer demands to offset the requirement for works.

4.9.4 Utilise existing third party infrastructure

Discounted because whilst various third parties have existing (operational and disused) pipeline infrastructure in the relevant geographical area, appraisal has concluded that none would be extensive enough, nor have sufficient capacity, to meet the NTS entry capacity of the PARCA to offset the requirement for new infrastructure.

4.9.5 New storage (LNG and / or natural gas)

Discounted because, notwithstanding the fact that NGG's Licence does not allow it to use storage in this way, it is concluded that the scale of storage necessary to seek to use peaks and troughs in supply do not provide an economic, efficient or environmentally appropriate solution to meet the PARCA requirement.

4.9.6 Connect to new markets (offshore pipelines to Ireland and France outside the NTS)

Discounted because these options require considerably more additional new infrastructure at greater cost and with greater environmental effects than other options. There is also a legal conflict preventing NGG holding its Licence to operate the NTS at the same time as it would need to hold a Shipper licence to commercially take gas off the NTS.

4.9.7 LNG transfer past the area of constraint

Discounted because it was concluded that there are unacceptable commercial and residual risks to the diversion of LNG to other terminals. A new dedicated LNG pipeline (approximately 300km from the South Hook Terminal at Milford Haven) would lead to greater environmental effects and at a much higher capital cost. Neither road nor rail tankers were considered capable of consistently providing certainty of transfer given the potential for transport network disruption.

4.9.8 Uprating with Maximum Operating Pressure (MOP) above equipment classification limits

Discounted following review of the challenges associated with uprating with MOP above equipment classification levels. This option is viable and gave increased gas flow capability compared with uprating with MOP below equipment classification limits. However, it does not reduce the amount of new pipeline required (to meet the NTS entry capacity) compared with MOP below equipment class limits and also presents additional technical (safety case), programme and operational challenges to be overcome compared with MOP below equipment class limits.

4.9.9 Connect into more northern / central parts of the NTS

Various options to increase the gas flow by reinforcing part of the existing network using combinations of uprating, compression and new pipelines were progressed to options appraisal.

Other new onshore and offshore pipeline connections were discounted on the basis of the benefit filter as they required: much longer pipelines, to increase capacity; compression as well as pipeline compared with options requiring the same pipeline without compression; or involved pressure uprating with greater additional changes compared with other similar options that were progressed.

4.9.10 Connect into more eastern / south eastern parts of the NTS

Two options to increase capacity by connecting into more eastern / south eastern parts of the NTS were progressed to options appraisal but an option entirely allowing the avoidance of a 2km section through the Cotswolds AONB was discounted due to being considerably longer (at least 50km longer) with greater environmental effects and greater costs.

4.9.11 Connect into south western parts of the NTS

A range of options incorporating various start points and combinations of reinforcement of the existing NTS, new onshore and offshore pipeline and potentially the use of existing River Severn crossings were considered to increase capacity by bypassing the constraint area into the south west part of the NTS. Compared with other options all performed more poorly on various grounds (including requiring longer pipelines, greater cost, technical factors and environmental effects) and were discounted.

4.9.12 Other options

Above ground pipelines were discounted because they present a variety of challenges compared with buried pipelines (e.g. restricting access, preventing restoration and re-use of land, in addition to safety and security risks) that outweigh any small reduction in cost of construction.

Localised bypass of the Wormington area of constraint was considered, however, under most circumstances the demand and supply patterns mean that gas flow is actually in opposite directions in the two sections of pipe making the option ineffective.

- 4.10 The shortlist of strategic options comprised onshore options including the following combinations summarised in Table 1 below:
 - 4.10.1 Pressure uprating i.e. increasing the Maximum Operating Pressure (MOP) of existing NTS pipelines;
 - 4.10.2 NTS reinforcement e.g. the construction of new pipelines (in some cases in addition to existing NTS capacity) and/ or additional compressor stations;
 - 4.10.3 New pipeline connections to other parts of the NTS.

Table 1 - Summary details of strategic options progressed to options appraisal.

Option- Refix	Option-short-nameX	New-pipeline- (km)¤	Pressure- uprating¤	New- compressor-siteli	Modifications- to-existing- compression- sites#	Extension to- existing AGIX	New-AGIR	Notes¤	ĸ
F3.1¤	New-compression-between-Felindre-and- Llanwdra-AGI-with-~37km-of-new-pipelineX	37¤	N¤	Υ¤	Υ¤	Ύ¤	Ύ¤	Pipeline-from Tirley-to-Wormington-compressor-site-(of- which-"3km-is-within-the-Cotswolds-AONS), Wormington- compressor-site-to-Honeybourne-AGI-and-between- Churchover-multijunction-and-compressor-sitess	×
F3.2¤	New-compression-between-Felindre-and- Llanwdra-AGI-with-~44km-of-new-pipelinex	44¤	N¤	Υ¤	Υ¤	Υ¤	Υ¤	Pipeline-as-F3.1-but-with-a-route-between-Tirley-and- Wormington-outside-the-Cotswolds-AONB¤	k
F3.3¤	New-compression-in-the-vicinity-of-Three- Cocks-AGI-with-~11km-of-new-pipelineX	11¤	N¤	Υ¤	Υ¤	Υ¤	N¤	Pipeline-from-Wormington-compressor-site-to-Honeybourne- AGI-and-between-Churchover-multijunction-and- compressor-sites¤	£
F4.1¤	New-pipeline-of-~92km¤	92¤	Ν¤	Ν¤	Υ¤	Υ¤	Υ¤	Pipeline-as-F3.1-plus-~55km-from-Felindre-towards-Llanwdra-¤	3
F4.2¤	New-pipeline-of-~99km≅	99¤	N¤	N¤	Υ¤	Υ¤	Υ¤	Pipeline-as-F3.2-(a-route-outside-the-Cotswolds-AONB)-plus- ~55km-from-Felindre-towards-LlanwdraX	33
F6.1¤	Uprating-below-MOP-limit-from-Milford- Haven-to-Three-Cocks-with-~37km-new- pipelinex	37¤	Ύμ	N¤	Υ¤	Ύμ	Υ¤	Pipeline-as-F3.1-¤	33
F6.2¤	Uprating-below-MOP-limit-from-Milford- Haven-to-Three-Cocks-with-~44km-new- pipelinex	44¤	Υ¤	N¤	Υ¤	Υ¤	Υ¤	Pipeline-as-F3.2X	X
F6.6¤	Uprating-below-MOP-limit-from-Milford- Haven-to-Three-Cocks-with-~11km-new- pipeline-x	11¤	Ύμ	N¤	Υ¤	Ύμ	N¤	Pipeline-as-F3.3¤	£
F7.1ĕ	New-~125km-pipeline-from-Three-Cocks-area-to- Alrewas-¤	125¤	Ν¤	Ν¤	Υ¤	Υ¤	Υ¤	Pipeline-from-the-Three-Cocks-area-to-Alrewas-routeing-to-the- west-of-Birmingham¤	X
G1.1¤	New-pipeline-of-~95km-from-Tirley-to-Aylesbury- via-Wormington¤	95¤	N¤	И¤	Υ¤	Υ¤	Υ¤	Pipeline-from-Tirley-to-Wormington-compressor-site-and- on-to-Aylesbury-AGI-with-a-minimum-of-~16km-through-the- Cotswolds-AONB-X	X
G1.3¤	New-pipeline-of-™104km-from-Tirley-to-Aylesbury- via-Honeybourne¤	104¤	N¤	N¤	Υ¤	Yμ	Υ¤	Pipeline-from-Tirley-to-Honeybourne-AGI-and-on-to- Aylesbury-AGI-with-a-minimum-of-~5km-in-the-Cotswolds- AONBK	83

- 4.11 Following the options appraisal, taking all factors into account, a shortlist of options was costed from an asset investment perspective. The preferred strategic proposal was option F6.6 (in Table 1 above) which comprised the following elements, and was supported by a Cost Benefit Analysis (CBA) which considered investment costs, constraints and contracts costs, and operational costs:
 - 4.11.1 Pressure uprating (with maximum operating pressure below equipment class limit) of the existing Feeder 28 pipeline between Milford Haven (Pembrokeshire) and Three Cocks (Powys);
 - 4.11.2 9km of new pipeline between Wormington and Honeybourne and 2km of new pipeline between Churchover Compressor and Churchover Multijunction; and
 - 4.11.3 Related works at several existing AGI sites to facilitate the pressure uprating, connection of new pipelines and effective compression at existing stations.
- 4.12 The preferred strategic proposal was selected because:
 - 4.12.1 It requires the least new infrastructure therefore minimising the impact of the Project on communities and the environment;
 - 4.12.2 It has the lowest capital cost with the greatest consumer benefit and represents the most economic and efficient solution for UK consumers:
 - 4.12.3 It maximises the use, extension and adaptation of existing NTS infrastructure, and minimises new infrastructure requirements. Analysis also shows this option performs well in sustainability terms and has the lowest carbon budget of the strategic options;
 - 4.12.4 It requires a much shorter length of new pipeline; and
 - 4.12.5 Of all options within the options appraisal it is the best performing in CBA.
- 4.13 Although it involves uprating and is technically more complex and a divergence from current practice, initial assessments by NGG indicated that the uprating would continue to

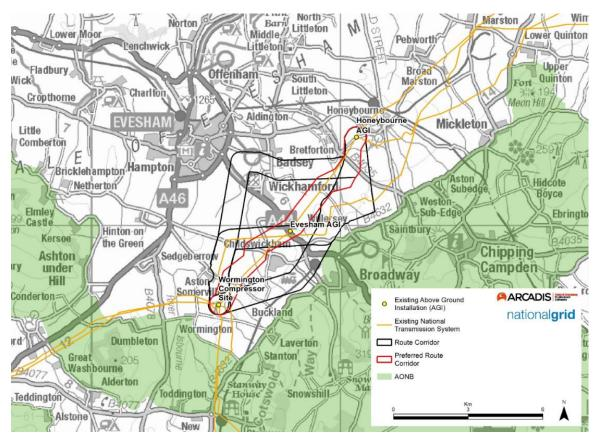
be safe and that any remaining challenges could be resolved and the option successfully delivered. Other options themselves were more complex in other terms. For example, some presented additional construction challenges due to additional transport infrastructure crossings and a more congested urban edge alignment. A back check exercise of the preferred strategic proposal identified in the Strategic Options Report was undertaken in early 2021, which confirmed that the option continued to be preferred following the release of FES 2020 data (the Strategic Options Report analysis having been based on FES 2019). In parallel, several sensitivity reviews were used to optimise the detailed composition and scope of the preferred strategic proposal. This work has led to the refinement of the preferred proposal.

- 4.14 In summary, this refinement involved reducing the extent of pressure uprating between Milford Haven and Felindre; specification changes to some of the new pipeline required (reducing from 1200mm to 900mm diameter); and some other improved designs reducing the extent and scope of some works by, for example, avoiding the need for site extensions through development of a solution based on modifications accommodated within existing operational land.
- 4.15 In particular, a partial bypass of Churchover compressor station facilitates efficient gas flows without needing to modify pipework within the compressor station itself, or modify the compressor units.
- 4.16 Reducing the pipeline diameter simplifies the connections at both ends of the pipeline.
- 4.17 Reducing the extent of uprating also:
 - 4.17.1 Mitigates the need for the LNG terminals to make modifications to facilitate discharge at the uprated MOP;
 - 4.17.2 Removes the requirement for a pressure reduction station at Blackbridge offtake (to reduce pressure of supply to Pembrokeshire power station to the same pressure as existing); and
 - 4.17.3 Removes the need for engineering works to reduce risk at new Building Proximity Distance (BPD) infringements (where existing buildings are within BPD when re-calculated at the higher pressure)
- 4.18 Following identification of the preferred strategic proposal, further technical studies were undertaken including Front End Engineering Design (FEED) to support NGG's CBA. More specifically, this included a process to identify routes for the two new sections of pipeline. The process comprised the following steps:
 - 4.18.1 Identification of Routeing Search Areas
 - 4.18.2 Identification of route corridors
 - 4.18.3 Evaluation of the constraints associated with each route corridor to inform the selection of preferred route corridors
 - 4.18.4 Identification of a preferred route corridor
 - 4.18.5 Evaluation of pipeline routeing constraints associated with the preferred route corridors
 - 4.18.6 Identification of a route for the pipeline
- 4.19 The process took into account the following:
 - 4.19.1 environmental considerations (biodiversity, landscape and historic constraints and physical aspects such as flooding);
 - 4.19.2 socio-economic (e.g. potential impacts on existing properties);

- 4.19.3 technical considerations (complexity, delivery and construction issues, sustainability and network capability);
- 4.19.4 capital cost and cost benefit analysis (weighing capital and lifetime costs against reduced system constraint costs); and
- 4.19.5 other considerations, including programme.
- 4.20 Routeing Search Areas were first defined for the two pipeline sections:
 - 4.20.1 Routeing Search Area A between Wormington Compressor Site and Honeybourne AGI (this routeing search area included an option to connect to the east of the Honeybourne Above Ground Installation, however, this was discounted as part of the options appraisal process);
 - 4.20.2 Routeing Search Area B between Churchover Compressor and Churchover Multi-Junction
- 4.21 The Routeing Search Areas excluded areas where it was considered to be inappropriate or very challenging to build a new gas pipeline based on defined criteria, including avoiding settlements and areas with extensive steep slopes as there would be associated challenges with construction. The Routeing Search Areas were also reviewed in the context of existing National Grid assets, connection points and environmental constraints.
- 4.22 Route corridors were identified within each Routeing Search Area based on a set of guiding principles which were based on national policy, legislation, industry guidance, constraints data and defined assumptions and parameters. Eight route corridors were identified for detailed appraisal and comprised:
 - 4.22.1 Six corridors within Routeing Search Area A
 - 4.22.2 Two corridors within Routeing Search Area B
- 4.23 The options appraisal was undertaken, and considered the following four topics:
 - Environment
 - Socio-economic
 - Technical
 - Cost
- 4.24 The emerging preferred option within Routeing Search Area A was route corridor A3 for the following reasons:
 - It would comply with safety standards;
 - It has very few statutory environmental or socio-economic constraints.
 - Route corridor A3 is located approximately 700m north east of the Cotswolds Area of Outstanding Natural Beauty (AONB) at its closest point, adjacent to the existing Wormington Compressor Site. Any effects on the setting of the AONB would be temporary during the construction period and could be reduced through careful routeing and siting of construction compounds. Route corridors A2, A4 and A6 would all lie directly adjacent to the AONB and whilst similar mitigation could be applied the effects would be slightly greater for these corridors closer to the AONB, therefore A3 was preferred over these corridors;

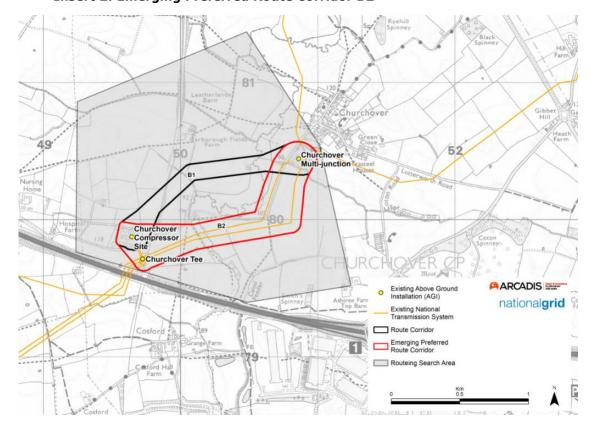
- Route corridor A3 is the lowest capital cost option. It is 4% less than the second cheapest route corridor (A5). Overall, route corridor A3 is the most economical solution;
- It represents a technically less complex solution as there are fewer river crossings needed in total for route corridor A3;
- It offers the potential to enhance system resilience / flexibility in the future as it includes Evesham AGI within the corridor, providing opportunity for future reconfiguration of the network to suit changing supply or demand.
- 4.25 Insert 1 presents all route corridors considered within Routeing Search Area A and the preferred route corridor A3 is shown with a red edged boundary.

Insert 1: Emerging Preferred Route Corridor A3



- 4.26 The emerging preferred option within Routeing Search Area B was route corridor B2 (see Insert 2) for the following reasons:
 - It would comply with safety standards;
 - It has very few environmental and socio-economic constraints;
 - It represents a technically less complex solution and enhances system flexibility. There is the potential to connect with the most southern existing feeder (Feeder 23) at the compressor tee which would provide network efficiency benefits under all flow scenarios and would be more robust than other options;
 - Route corridors B1 and B2 are a similar length, therefore capital costs would be similar. However, overall capital cost may be reduced with route corridor B2 by utilising the functionality of the tee site7;

- Route corridor B2 avoids constructability issues associated with the wetter areas associated with B1;
 - Preferred tie-in points at Churchover Multi-junction are more feasible within route corridor B2;
 - Towards the end of the appraisal NGG also identified plans for a solar generation site (now with an approved consent) which overlaps substantially with corridor B1.
- 4.27 Insert 2 presents both route corridors considered within Routeing Search Area B and the preferred route corridor B2 is shown with a red edged boundary.



Insert 2: Emerging Preferred Route Corridor B2

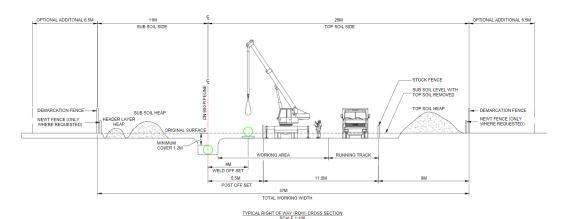
- 4.28 Following further analysis of constraints and consultation, Route corridor A3 was confirmed as the most appropriate route for the Wormington to Honeybourne pipeline and Route corridor B2 was confirmed as the most appropriate route for the Churchover pipeline.
- 4.29 Route corridor A3 represents the most direct, shortest and economic corridor. It is also the least environmentally constrained route. It represents a technically less complex solution as there are fewer river and road crossings required. It also has the potential to be adapted to enhance system resilience / flexibility as it passes close to Evesham AGI, providing opportunity for future reconfiguration of the network to suit changing supply or demand.
- 4.30 Route corridor B2 represents a technically less complex solution, has fewer construction risks than route corridor B1 (which has wetter ground conditions) and there is the potential to connect with the most southern existing feeder (Feeder 23) at the compressor tee which would provide network efficiency benefits under all flow scenarios and would be more robust.
- 4.31 Overall the preferred strategic proposal, as refined, requires the least new infrastructure and thus minimises the impact of the Project on communities and the environment; and has the lowest capital cost with the greatest consumer benefit. It therefore represents the most economic and efficient solution for UK consumers.

5. **DESCRIPTION OF THE PROJECT**

- NGG has undertaken engagement on the preferred strategic proposal with a wide variety of stakeholders including relevant statutory bodies, the PARCA customer SHGCL, political representatives, potentially affected landowners and the general public through a variety of approaches. Feedback from engagement will continue as detailed design work matures and was taken into account ahead of planning submissions. This supports the acquisition of necessary rights for the construction and operation of the infrastructure through voluntary agreements or compulsory purchase where necessary.
- 5.2 A summary of the Project is provided at paragraph 1.2 above. This section 5 provides further detail on:
 - 5.2.1 the infrastructure that will be installed; and
 - 5.2.2 the extent of land over which new rights are needed to facilitate the construction, operation and future maintenance of the Project.
- 5.3 The component parts of the Project are described below:

Pipeline Construction (shown coloured light blue on the Order Maps)

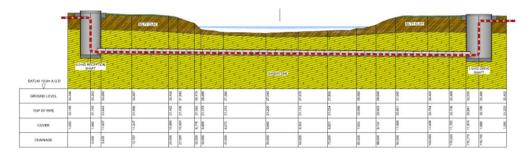
- Two sections of underground gas pipeline are to be constructed- a new 9km long, 900mm diameter section between Wormington (Gloucestershire) and Honeybourne (Worcestershire); and a new 2km long, 900mm diameter section of gas pipeline in Churchover (Warwickshire).
- 5.5 Construction of the pipeline will be undertaken using a combination of trenched installation techniques across open land, and trenchless methods, such as Horizontal Directional Drilling, to cross obstacles where appropriate, including (but not limited to) roads, buried utilities and watercourses.
- A package of "Pipeline Construction Rights" will need to be acquired over the 'corridor' of land shown coloured light blue on the Order Maps to enable construction to take place. The construction corridor is typically 37m wide, but a width of 52m will be needed where there are road, utility or watercourse crossings.
- 5.7 The diagram below is a cross-sectional representation of the typical working corridor for trenched installation:



- 5.8 The working corridor is made up of the following component parts:
 - Pipe trench: this is the excavation within which the 900mm pipe will be installed.
 - Working areas: these are areas on either side of the pipe trench which are needed to allow the safe and efficient movement of personnel, plant and machinery used to perform the construction activities required. These areas will


include space to weld, inspect and coat the pipeline before it is lowered into the trench.

- Topsoil Bund: these areas will be used for the storage of the topsoil.
- Subsoil bunds: These areas will be used to store the soil that has been excavated to create the trench. The subsoil removed from the trench will be stockpiled adjacent to the area where it was removed from to ensure the soil is returned to the same areas during reinstatement. The subsoil will be stored as far as practicable away from the topsoil to prevent mixing of soil types.
- Running Track: the working corridor will include a running track for construction traffic along the pipeline route. The running track will be typically approximately 4m wide increasing up to 10m where there are passing places. This is particularly important to ensure access in the event of an emergency.
- Fence: to ensure compliance with the CDM regulations the working area will be fenced off to define the area in which the construction activities will be undertaken. Fencing types will be selected based on the purpose required (e.g. To exclude stock, to exclude horses, to demarcate vehicle and pedestrian/working areas where required, to provide security in high risk areas).
- There are a number of points along the pipeline where the pipe needs to 'cross' (i.e. be installed beneath) obstacles such as roads, certain utilities and watercourses. The working 'corridor'/area needs to be wider at these points to allow space for the specialist installation equipment to be set up and used. NGG has sought to identify so far as practicable the obstacles along the pipeline which will need to be 'crossed'. However, the need for further trenchless installations may be identified during construction.
- 5.10 The diagram below is a cross-sectional representation of an example of the equipment that may be used for trenchless installation:



- 5.11 This depicts a microtunnel technique which may be used at the A44 road crossing. The pipe is installed in a small diameter tunnel between launch and reception shafts.
- A package of "Pipeline Rights" will need to be acquired over a narrower 24.4m corridor of 5.12 land in which the pipeline and associated equipment is located to enable it to be operated, repaired, maintained, and protected from interference. (See section 7 below). This 24.4m corridor will be 12.2m either side of the centreline of the pipeline, within the land shown single hatched red on the Order Maps. The corridor of land over which rights are required for the operation, repair, maintenance and protection of the pipeline will be narrower than the corridor of land over which rights are required for construction because it is extremely unlikely that the pipeline would need to be re-laid in its' entirety necessitating a working area of 37m/52m in width. The reduction in width of land over which rights will be acquired for operation, repair, maintenance and protection as compared to the width of land over which rights will be acquired for construction will be compensated for by use of land further up or down the Pipeline Rights area for the storage of excavated soil and equipment should a section of pipeline need to be replace. The only exceptions to this are that rights may need to be acquired to retain, repair, maintain and protect installed pre-construction drainage systems (which are described in more detail at paragraph 5.26 below) anywhere within the land shown hatched red on the Order maps, and to take access to the pipeline from the nearest public highway.

- 5.13 The area of land over which the Pipeline Construction Rights are to be acquired is shown shaded light blue on the Order Maps, and the area over which the Pipeline Rights are to be acquired is shown single-hatched red. As the exact location of the pipeline will not be known until after construction has commenced, there is an overlap between the two areas of land. This is illustrated on the Order Maps by overlapping red single hatching over a light blue shading.
- There are a number of other instances where two different packages of land rights are proposed to be acquired over the same plot within the Order Land and this is illustrated within the Order Maps by single-hatching of one colour over another shaded colour on the relevant plot. For example, 'Lagoon Rights' (see paragraph 5.15 below) will need to be acquired over plots 122 and 129, together with other plots, to enable a lagoon to be created and used during construction of the pipeline. Following completion of construction the lagoon will be removed and Access Rights will need to be acquired over plots 122 and 129 to enable access to be taken subsequently. By way of illustration, the relevant part of the key/legend is extracted below:



Lagoons (shown coloured purple on the Order Maps)

- 5.15 Water will be needed to pressure test the pipelines as part of the commissioning process. In order to ensure that there will be sufficient water available for that purpose at the right time of year (late summer 2024), NGG will create a lagoon which will enable it to extract water from the River Swift and Badsey Brook during periods of higher flow (more likely in winter and spring) and store it until it is required. This will ensure that environmental rules relating to the abstraction of water are complied with.
- 5.16 A package of "Lagoon Rights" will need to be acquired over the area of land required to create a lagoon (shown coloured purple on the Order Maps) as explained in section 7 of this Statement.

Modifications

- 5.17 The construction works that are required for uprating of the existing pipeline are as follows:
 - 5.17.1 Upgrading or replacing equipment that fails uprating assessments. At Cilfrew, this includes the pressure reduction module which lowers the pressure of process gas so that it can be used as fuel gas for the on-site boilers. Cilfrew is a Pressure Reduction Station which regulates flow and reduces pressure of process gas on Feeder 28 before it flows onto Feeder 2.
 - 5.17.2 Addition of equipment to manage the pressure boundaries introduced. At Three Cocks, this includes configuration of existing valves to Emergency Shut Down valves which will close when the upstream pressure exceeds allowable downstream pressures. Three Cocks is a Pipeline Internal Gauge (PIG) trap site. PIG's facilitate collection of asset health data on pipelines and PIG trap sites

- facilitate their launch and retrieval and start, end and intermediate locations along pipelines.
- 5.17.3 Similar modifications are required at Felindre Multijunction, Alltwern and Llanwrda, but there are no land requirements identified for these modifications. For modifications at Felindre CS and Tirley, land within NGG ownership will be utilised.
- 5.18 The construction works that are required at compressor stations is rewheels. Rewheels are changes to the impellors within existing compressors to allow them to operate efficiently in different flow and pressure head conditions.
- 5.19 The construction works that are required at Tirley is replacement of a Non-Return Valve with a flow control valve, to allow the use of an existing reverse flow bypass as a high-flow stream in the West to East flow direction.
- 5.20 These modification works will generally take place on NGG-owned land but some third party land may be needed during the carrying out of the works (see section below regarding construction compounds).

Construction Compounds (shown coloured green on the Order Maps)

- 5.21 In total there are 8 construction compounds:
 - 5.21.1 One at both ends the two new sections of pipeline= 4
 - 5.21.2 One both sides of the new A44 crossing, where front end engineering design work has identified a requirement for a microtunnel= 2
 - 5.21.3 One each at Three Cocks Pig Trap Facility and Cilfrew Pressure Reduction Station= 2
- The construction compound at Three Cocks will facilitate modifications to Three Cocks PIG Trap facility. This site is used to launch and receive Pipeline Internal Gauge (PIG) tools which inspect the condition of the pipelines comprising the NTS. It is on a section of pipe that will be pressure uprated as part of the Project. Any equipment not suitable and safe to operate at the uprated pressure will be modified or replaced and some additional equipment will be installed to manage the pressure threshold introduced.
- 5.23 The construction compound at Cilfrew will facilitate modifications to Cilfrew Pressure Reduction Station to ensure that it can effectively reduce the uprated gas pressure down to the existing operational pressure of Feeder 2.
- 5.24 A package of "Construction Compound Rights" will need to be acquired over these areas of land (shown coloured Green on the Order Maps) as explained in section 7 of this Statement.

Accesses (shown coloured yellow and orange on the Order Maps)

5.25 A number of access routes will be needed from the nearest public highway to facilitate (1) construction, and (2) operation and maintenance of the pipeline. Packages of 'Construction Access Rights' and 'Access Rights' will need to be acquired over the land coloured yellow and orange on the Order Maps respectively, for those purposes.

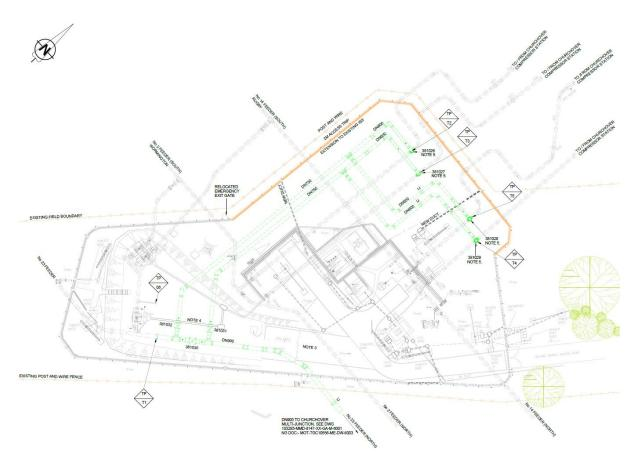
Land Drainage (shown coloured dark blue on the Order Maps)

Pre-construction drainage works/systems are required to ensure that water draining from adjacent land is carried away from the construction working areas. This drainage system will remain post-construction, alongside post-construction drainage systems designed to ensure that the land drains freely and can continue to be used as productive agricultural land. Front-end engineering design work has identified small sections of land where these drainage systems cannot be wholly accommodated within the Pipeline Construction Rights area due to local topology and availability of discharge outfalls for the drained water.

5.27 A package of "Drainage Rights" will need to be acquired for this purpose, outside the Pipeline Construction Rights corridor, over the areas of land shown coloured dark blue on the Order maps.

Freehold acquisition (shown coloured pink on the Order Maps)

5.28 Acquisition of land is required at Churchover Tee to facilitate the connection of new belowground infrastructure (new 2km pipeline) into the existing infrastructure. The conceptual design for this is shown below, with the extension to the existing security fence-line shown in orange. The 'post-and-wire' fence represents the extent of the land coloured pink on the CPO Maps. An existing Pipeline Inspection Gauge trap will be removed to connect the new pipeline and the Pipeline Inspection Gauge retrieval facility will be moved to Churchover Multi Junction as part of the connection works there. Other pipework will be installed to connect the new pipeline into the suction and discharge pipelines that run between Churchover Tee and Churchover Compressor Station, so that gas in the new pipeline can be compressed to higher pressures and pushed towards Peterborough. Due to constraints identified during extensive site investigation in 2022, there are no suitable tie-in points wholly within the existing site footprint so it will be necessary to extend the existing security fence line to include more land for the new infrastructure. Some of the new pipework will have to be located above ground, so it will be necessary to protect it from interference for safety and security reasons and it will not therefore be possible for the land to be used for any concurrent purpose. While additional land is needed the extension has been designed to be as small as possible, whilst complying with NGG and external specifications for the layout of above ground infrastructure.



Security Rights (shown shaded brown on the Order Maps)

A package of "Security Rights" is also required over a 5m security 'buffer' outside of the perimeter fence of the Churchover Tee facility. This is to prevent the erection of any buildings or structures, the placing or storage of any equipment or materials, the parking of any vehicles, the planting or growing of any trees, shrubs or other vegetation on, or the

increase in the ground level of, the land, which would reasonably foreseeably enable the security fences around the permanent infrastructure to be scaled/breached. This 5m security 'buffer' is shown shaded brown on the CPO Maps.

6. **OVERVIEW OF THE ORDER LAND-**

- 6.1 The Order Land is shown on the maps that accompany the Order. It comprises all of the land required for the construction, operation, repair, maintenance and decommissioning of the Project:
- New pipeline from Wormington to Honeybourne (Order Maps 2 to 8)- The Order land over which rights are required for the new 9km pipeline between Wormington and Honeybourne and the associated temporary construction compounds, is comprised of agricultural land. The route of the pipeline passes through both arable and grass land. The land grade varies from very good to good-to-moderate, being part grade 2 but primarily grade 3 as defined in the Agricultural Land Classification of England and Wales plans (published in 2010). The route does not directly affect any residential curtilage or directly affect any farm buildings. The proposed permanent access routes for operation and maintenance of the Project predominantly utilise existing field accesses from the highway but also some farm tracks that pass in close proximity to residential properties. The route of the new gas pipeline crosses many physical features such as watercourses, hedges, ditches and roads, which will need to be crossed using trenchless installation techniques.
- New pipeline in Churchover (Order Map 1)- The Order land over which rights are required for the new 2km pipeline at Churchover and associated temporary construction compounds, and land which is required (freehold) for works at Churchover Tee, is comprised of agricultural land. The route of the pipeline passes through arable and grass land. The works interact with land comprising of grade 2,3 and 4 classed respectively as Very Good, Good to Moderate and Poor I as defined in the Land Classification of England and Wales plans (published in 2010). The route does impact areas that do not appear to be actively farmed for commodity production. The route does not affect any residential curtilage or directly affect any farm buildings. The proposed permanent access routes required for operation and maintenance of the Project predominantly utilise existing field access points from the nearest adopted highway and farm tracks that adjoin adopted highways. The route of the gas pipeline crosses many physical features such as watercourses, hedges, ditches, roads and a canal feeder.
- Three Cocks Pig Trap Facility and Cilfrew Pressure Reduction Station (Order Maps 9 and 10)- The temporary construction compounds surrounding the Above Ground Infrastructure (AGI) extensions at Three Cocks and Cilfrew are comprised of agricultural land, both permanent pasture and arable land. The compounds will be required during the construction phase only. Following construction the compounds will be removed and the land will be reinstated.

7. LAND AND NEW RIGHTS TO BE ACQUIRED

Freehold Acquisition

- 7.1 NGG is taking a proportionate approach to acquisition and only seeks to acquire the freehold of land for the purposes of the installation of above ground apparatus adjoining the existing National Grid installation at Churchover Tee. The apparatus is required to be installed above ground due to the constrains of existing apparatus below the ground. This apparatus, for security and safety, will be incorporated into the existing National Grid site. The Churchover main works compound for the pipeline construction will also be utilised for these works. In all other instances rights in land will be acquired.
- 7.2 The Order Land that NGG seek to acquire the freehold to is shown coloured pink on Order Map.

Compulsory acquisition of new rights

- 7.3 The new rights sought by NGG have been separated into 'packages' based on their purpose and applied to specific plots, as appropriate. Some of the rights are only required for temporary purposes, such as the creation of construction compounds, and will only be exercised during the construction phase. Other rights will be required permanently, such as the right to keep installed, operate, maintain and decommission the new sections of pipeline.
- 7.4 The rights 'packages' have been tailored in this way to ensure that a proportionate approach to compulsory purchase is taken, and that the impact for affected landowners and occupiers is limited so far as reasonably practicable.
- 7.5 The rights packages are defined in full in the Order and are replicated at **Appendix 1** to this Statement. Column 2 to the Schedule to the Order explains whether or not it is proposed to acquire land or new rights in respect of the numbered parcels of the Order Land. Where new rights are proposed to be acquired, the description identifies the name of the appropriate rights package.

The rights packages may be summarised as follows:

Name of Rights Package	Rights	Colour on Order Maps
Pipeline Construction Rights	Rights to construct the new pipelines.	Light blue
Pipeline Rights	Rights to retain, operate, maintain etc. the new pipelines and associated infrastructure, including rights to protect the pipelines from damage and interference.	Single- hatched red
Construction Compound Rights	Rights to create, use and remove a construction compound within which materials and equipment may be stored and welfare facilities provided.	Green
Lagoon Rights	Rights to create, use and remove a lagoon to store water required for hydrotesting the pressure of new gas pipes.	Purple
Construction Access Rights	Rights to take access over the land with or without personnel, vehicles and equipment etc. for the purpose of constructing the Project.	Yellow
Access Rights	Rights to take access over the land with or without personnel, vehicles and equipment etc. for the purpose of operating and maintaining the Project.	Orange
Drainage Rights	Rights to carry out de-watering, and to install, retain, maintain etc. land drainage systems, including rights to prevent damage of or access to the land drainage systems.	Dark blue
Security Rights	Rights to: prevent the erection of any buildings or structures, the placing or storage of any equipment or materials, the parking of any vehicles, the planting or growing of any trees, shrubs or other vegetation on, or the increase in the ground level of, the land, which would reasonably foreseeably enable fences on adjoining land to be scaled/breached; and remove, fell, trim or lop trees, bushes and other vegetation.	Brown

8. APPROACH TO ACQUISITION BY AGREEMENT

- 8.1 The Schedule to the Order identifies those persons with an interest in the Order Land. NGG has attempted to engage constructively in meaningful discussions with all known owners and occupiers of the Order Land, with a view to acquiring the land and new rights needed for the Project by agreement if at all possible, in accordance with the CPO Guidance.
- 8.2 Having identified the relevant land owners through contact referencing, which commenced in February 2021, NGG has undertaken a program of engagement with each landowner and their professional advisors through; letters/email correspondence, telephone communication and face-to-face meetings where appropriate. Please see the schedule of engagement at **Appendix 2** for further detail.
- 8.3 NGG issued proposed Heads of Terms on the following dates:

Rights Section	Summary of terms issued	Date Heads of Terms Issued
Wormington to Honeybourne & Churchover Pipeline	Heads of Terms for Option to Easement and Heads of Terms for Option to Lease offered to all parties identified.	22 nd October 2021
Wormington to Honeybourne	Occupier consent forms issued to all occupiers with an unexpired term in excess of 3 years.	17 th November 2021
Wormington to Honeybourne additional terms issued	Identification of further temporary working area requirements and an additional set of Heads of Terms for Lease were issued.	16 th December 2021
Wormington to Honeybourne additional terms issued	Additional terms were issued to two of the parties following a request to progress agreements with separate legal entities.	17 th December 2021
Churchover Tee	Heads of Terms offered for Option to Easement and freehold acquisition for Churchover Tee extension. NB: Freehold subsequently confirmed to be required.	10 th January 2022
AGI Sites	Heads of Terms for Option to Lease were issued.	12 th January 2022
AGI Sites Additional Terms offered	A further set of Heads of Terms for Lease were issued where it was identified that additional land was required.	20 th April 2022
Wormington to Honeybourne additional terms issued	Revised terms issued to reflect reduction is temporary land required to facilitate construction.	11 th May 2022
Churchover Pipeline	Updated Plan issued to Wyggeston's Hospital Branch Trustees	10 th June 2022
AGI – site access (Cilfrew)	Termed deed of Easement for access	28th June 2022
Wormington to Honeybourne	Heads of terms for option to easement following change of ownership.	14 th September 2022

- As part of NGG's Heads of Terms an incentive payment was offered for signed documents to be returned within 6 weeks of issue. Following these offers, Fisher German, on behalf of NGG, have actively negotiated the Heads of Terms with parties that have engaged and have issued follow-up correspondence seeking a response where engagement has been limited. In December 2021 NGG issued draft copies of the template Deed of Easement along with a Code of Practice to those landowners and agents who requested sight of the documents. NGG also agreed to rebase the incentive period for the additional payment from the 16th December 2021 to 31st January 2022 following the issuing of a draft Deed of Easement and Code of Practice to parties who requested it. NGG have retained a flexible position on the incentive periods where landowners have been unable to meet the periods due to factors out of their control.
- 8.5 In accordance with NGG's Payment Schedule for New Gas Transmission Assets an offer has been made of 80% of the assessed agricultural value for the anticipated easement area. The incentive payment referred to above was comprised of a 20% uplift on the easement payment (split between the tenant and landowner where appropriate).
- 8.6 The voluntary negotiations have resulted in 25 signed Heads of Terms for Options and Easements at the time of writing which are currently being legally documented by the solicitors, with two Options having now been legally exchanged.
- 8.7 NGG has sought access for non-intrusive walkover surveys to help inform the more detailed design of the proposed pipeline routes, the working areas required and to enable NGG to undertake initial environmental assessments. NGG has reached agreement for the majority of survey access required and is in negotiations with two remaining landowners. Intrusive surveys are currently being programmed and agreed with landowners.

9. **CONSENTS REQUIRED FOR THE PROJECT**

9.1 The consents required for the Project are defined by the nature and scale of the Project and its potential environmental effects. Screening opinions have confirmed that the Project does not constitute development for which an Environmental Impact Assessment is required. This was confirmed for the two new pipeline sections and their associated connection works, with BEIS (as the relevant authority) in their scoping opinion dated 17th December 2020. Similarly, confirmation that the proposed works at Cilfrew and Three Cocks (required to be screened by virtue of potential area of works) did not constitute EIA development was also received from the respective authorities Swansea Council (6th March 2021), Neath Port Talbot Council (30th March 2021), and Powys County Council (15th March 2022).

Consents already in place

- 9.2 Screening opinions have confirmed that none of the works constituted EIA development, so the construction of the pipeline, any temporary works and any works within existing operational land become activities that can be undertaken as permitted development. The relevant legislation is:
 - 9.2.1 Works in Wales⁵:
 - 9.2.1.1 Schedule 2, Part 17, Class F Development by Statutory Undertakers
 - 9.2.1.2 Schedule 2 Part 4 Class A Temporary Buildings and Works.
 - 9.2.2 Works in England⁶:

Town and Country Planning (General Permitted Development) Order 1995 (as amended)

Town and Country Planning (General Permitted Development) (England) Order 2015

- 9.2.2.1 Schedule 2, Part 15, Class A Power Related Development Gas Transporters
- 9.2.2.2 Schedule 2 Parr 4, Class A Temporary Buildings and Structures.
- 9.3 Formal Prior Notification (with a 56 day statutory response period) was only required for the new pipeline works at Churchover and between Honeybourne and Wormington. This was submitted in February 2022. The notification periods expired in mid-April 2022. There is no formal requirement for approval by the relevant authorities of such notifications and no queries or comments have been received from any authority.
- 9.4 NGG also informed the relevant local authorities (as set out below) of the other permitted development works (where formal prior notification is not required) and provided 28 days' for any comments. The final submission related to Three Cocks in January 2022. All relevant response periods have passed and no comments have been received:
 - 9.4.1 Swansea Council Altwerne and Felindre
 - 9.4.2 Powys Three Cocks
 - 9.4.3 Neath Port Talbot Cilfrew
 - 9.4.4 Carmarthenshire Llanwrda
 - 9.4.5 Tewkesbury Borough Council Tirley
- 9.5 Some of the works do require applications for express planning permission under the Town & Country Planning Act 1990 ("**TCPA**"). These are as set out below along with the dates of submission and responses received:
 - 9.5.1 Churchover Tee A permanent extension to the existing AGI is required at Churchover Tee. A planning application (Reference R22/0130) was made on 16th February 2022. Planning Permission was granted pursuant to the application on 8 August 2022 for the extension.
 - 9.5.2 Temporary Means of Access. Temporary means of access requiring TCPA submissions are required at two locations on the Wormington to Honeybourne Section of pipeline. Initial discussions with the relevant Highway Authorities has confirmed acceptability in principle of these locations. Relevant applications will be made imminently for the following two locations following recent landowner discussions:
 - 9.5.2.1 A44 to south east of Evesham on Pitchers Hill
 - 9.5.2.2 B4035 Weston Road to south west of Honeybourne Airfield
- 9.6 NGG does not need additional planning or environmental consents for pipeline uprating as the uprating itself is within the scope of existing pipeline construction permissions and leads to no permanent or temporary land use or environmental changes.

Consents that will be required or for which additional approvals are required

- 9.7 It is expected that the following consents, which are not provided for in the permission(s) and consent(s) already secured will be required:
 - 9.7.1 Approval of details etc. required by TCPA planning conditions relating to the Churchover Tee extension

Certain details of the TCPA permission may require approval prior to the commencement of construction. This would typically be progressed by the construction contractors to be appointed by NGG.

9.7.2 Update to certain details of Traffic Management Plans and Construction Environmental Management Plans

Certain details of draft documents will be reviewed with relevant departments of the local planning authorities to ensure their continued validity prior to the commencement of construction. This would typically be progressed by the construction contractors to be appointed by NGG.

9.7.3 **Protected Species Licences pursuant to the Wildlife and Countryside Act 1981 and Conservation of Habitats and Species Regulations 2010**

Agreement has been secured with Natural England to adopt a District Licence approach in respect of Great Crested Newt mitigation for the Wormington to Honeybourne pipeline. This is being delivered by Naturespace and will be implemented ahead of the commencement of construction activity. In respect of other species, further surveys (over and above those completed to date) will be completed prior to construction (surveys are expected to be completed in the period February to September 2023) to ensure compliance with species legislation, an approach that is normal practice in view of species mobility. This further survey work is expected to be completed by the construction contractors to be appointed by NGG.

9.7.4 Temporary highway/footpath diversions etc.

Whilst the requirement for temporary closure/diversions has been identified due to the pipeline route crossing a number of Public Rights of Way, exact arrangements will be influenced by the construction contractors methods and programme and will only be established after appointment. Initial engagement with the local highway and public rights of way officers has raised no concerns and we see no reasons why such diversions /agreements would not be granted.

9.7.5 Abstraction & discharge licences to allow a temporary lagoons to be created

As explained at paragraph 5.15 above, water will be required to complete hydrotesting of the new sections of pipeline to ensure their integrity. NGG has identified suitable locations for the abstraction from watercourses crossed by the two pipelines and established in principle with the Environment Agency the availability and acceptability of abstraction of the volume necessary noting some normal restrictions preventing abstraction under low flow conditions in the watercourse. Water will be abstracted and stored in temporary lagoons before being discharged at the point of abstraction following the completion of hydrotesting.

9.8 The aforementioned requirements are typical for this type of development and NGG is familiar with the necessary scope of works to fulfil these. Should additional consents/licences be identified as being required as the Project's detailed design develops, NGG is confident that these will also be satisfactorily agreed with the relevant authorities'.

10. SPECIAL CONSIDERATIONS

10.1 This section deals with those parts of the Order Land for which special provision is made.

Crown Land

10.2 There are a number of plots of Order Land in which the Ministry of Defence have rights of access. These rights are therefore Crown interests and cannot be compulsorily acquired. While NGG only intend to acquire specific new packages of rights in these plots, the Crown

interests have been expressly excluded from the descriptions of the plots in the Order Schedule.

Statutory Undertakers Land

- Paragraph 3 of Schedule 3 to the Acquisition of Land Act 1981 ("1981 Act") provides that where land over which a right is to be acquired by virtue of a compulsory purchase order includes land which has been acquired by a statutory undertaker for the purposes of its undertaking and that undertaker makes and maintains a representation against its confirmation, the order cannot be confirmed including that statutory undertaker's land, unless the Secretary of State is satisfied that the rights over land:
 - (a) can be purchased without serious detriment to the carrying on of the undertaking, or
 - (b) that any detriment to the carrying on of the undertaking, in consequence of the acquisition of the right, can be made good by the undertakers by the use of other land belonging to or available for acquisition by them and a certificate is provided to that effect.
- 10.4 A number of plots of the Order Land are owned by statutory undertakers. The table below details those plots which statutory undertakers own and the status of negotiations with them. As can be seen, NGG is in advanced negotiations with all of the statutory undertakers who own Order Land with a view to securing the rights it requires for the Project.

Statutory Undertaker	Plot No.	HoTs agreed	Agreements Complete
Waterways Infrastructure Trust c/o Canal and River Trust	9 and 11	Yes	
Severn Trent Water	2	Yes	

- Canal and River Trust (CRT) The 2km section of pipeline at Churchover crosses land owned by the Waterways Infrastructure Trust c/o CRT. This land forms a canal feeder. The pipe is proposed to be drilled under the canal feeder and is not expected to impact with the operation or use of the canal feeder during construction or post construction. Heads of Terms for an agreement have been agreed with CRT.
- Severn Trent Water (STW) A proportion of the access to the temporary working area at Churchover interacts with land owned by STW. This land falls outside of the STW operational fence but NGG propose to utilise a shared access outside of the operational site. NGG do not expect to limit the access to STW site, as such there would be no detriment to STW's statutory function. Heads of Terms for the access rights required for the Project have been agreed.

Local Authority Land and Statutory Undertakers Land

Paragraph 4 of Schedule 3 to the 1981 Act relates to land which is the property of a local authority or has been acquired by a statutory undertaker for the purpose of its undertaking. As noted above, some of the Order Land is owned by statutory undertakers, albeit it is not all 'operational land' per se. Heads of Terms for voluntary agreements have been agreed with these undertakers as noted above. Some of the Order Land is owned by a local authority, Worcestershire County Council (Plots 44, 48, 49, 50, 51, 52, 53, 54, 55 and 95).

NGG has agreed Heads of Terms with Worcestershire County Council and the voluntary agreements are currently being negotiated by the solicitors.

10.6 Paragraph 4(2) of Schedule 3, provides that if objections to the inclusion of such land in a compulsory purchase order are made and not withdrawn, that order shall be subject to special parliamentary procedure. However, paragraph 4(3) of schedule 3 provides that where the person acquiring the interest is a statutory undertaker, paragraph 4(3) of schedule 3 shall not apply. As NGG holds a Licence under the 1986 Act, it is a statutory undertaker for the purposes of the 1981 Act, and special parliamentary procedure would not therefore apply in the event that an objection under paragraph 4(2) of Schedule 3 was outstanding.

Open Space Land

10.7 None of the Order land falls within the definition of 'common', 'fuel or field garden allotment' or 'open space' for the purposes of paragraph 6 of Schedule 3 to the 1981 Act.

Land held inalienably by the National Trust

10.8 None of the Order land comprises land held inalienably by the National Trust for the purposes of paragraph 5 of Schedule 3 to the 1981 Act.

11. **DELIVERY AND RESOURCES**

- 11.1 The detailed design and build of the pipelines shall be delivered by a single contractor or joint venture. Tendering for the work has begun and the contract will be awarded in Autumn 2023.
- 11.2 The successful contractor shall then undertake the detailed design of the two pipelines and associated connections to the existing network (the NTS).
- 11.3 Construction of the pipelines is anticipated to start in early 2024, with the completion of working being in December of the same year.
- 11.4 NGG is responsible for and has assessed the costs of developing, constructing, and financing the Project. It is also responsible for and has assessed the compensation that will be payable for the acquisition of land and rights required for the Project whether pursuant to a voluntary agreement or the Compensation Code, including advance payments and blight claims.
- 11.5 NGG's infrastructure investments are funded through a combination of consumers and NGG itself. Consumer funding comes from an appropriately balanced financial framework which is key to current and future consumers being fairly charged for the networks they use and the services they receive, and this is achieved via Ofgem's regulatory framework known as RIIO T2 (Revenue = Incentives + Innovation + Outputs). RIIO-T2 is a price control which runs for five years, from 2021-2026. Ofgem reviews the level of funding provided on a periodic basis at the start of, and during, each price control period. The funding for the Project will be determined though the RIIOT2 Funded Incremental Obligated Capacity (FIOC) Re-Opener Price Control Deliverable Uncertainty Mechanism as prescribed by NGG's Licence, the process for which is described in paragraph 11.6 and 11.8. This mechanism is specifically designed for the purpose of ensuring NGG receives the funding to enable it to meet its obligations under its Licence and the Uniform Network Code⁷, as detailed within the statutory duties section in Chapter 3 of this Statement.
- 11.6 The process involves two separate stages. The first stage requires NGG to receive approval for the Project's needs case before proceeding to stage two. In July 2021, NGG submitted a needs case for significant investment for the Project. As part of this process, Ofgem has reviewed and approved the needs case for the Project on 14 December 2021.

30

⁷ UNC Document | Joint Office of Gas Transporters (gasgovernance.co.uk)

- 11.7 The second stage involves submitting a detailed funding request in the form of a Project Direction application. At this stage, Ofgem will make its final decision as to the level of funding available for the Project. NGG is proposing to make its submission in Summer 2023.
- 11.8 Given National Grid's working capital, strong credit rating, and needs case for the Project approved by OfGEM, the requisite funds are available to meet the implementation and land acquisition/compulsory purchase compensation costs associated with the Project as and when required (including any advance payments). Accordingly, NGG considers that the criteria in paragraphs 13 and 14 of the CPO Guidance are satisfied.

12. HUMAN RIGHTS CONSIDERATIONS AND THE EQUALITY ACT

Human Rights

- 12.1 Each plot of land described in the Order is required either for the purposes of the Project, or is needed to facilitate, or is incidental to the Project.
- 12.2 NGG is taking a proportionate approach to compulsory acquisition and, rather than seek to acquire the freehold title to all of the Order Land, is seeking to acquire a combination of freehold title (for the new infrastructure at Churchover Tee) and permanent rights (such as rights to install and maintain the new sections of pipeline).
- 12.3 NGG has sought to acquire the rights and interests in land which are required to deliver the Project through private treaty negotiation. Details of the negotiations to date are set out in section 8 of this Statement.
- 12.4 NGG considers that it has taken a proportionate approach to land assembly, having regard to the impact on those holding interests in the Order Land. NGG has sought to acquire only such land and/or interests which are absolutely necessary for the Project to proceed.
- 12.5 Notwithstanding the substantial efforts that have been made to acquire interests in the land by way of voluntary agreement, as at the 20th of October 2022, NGG has been unable to secure all of the interests required for the Project by negotiation. It is therefore necessary to seek compulsory powers to enable delivery of the Project.
- 12.6 Negotiations to acquire interests by private treaty will continue in parallel with the CPO process. Where an agreement is reached with the owner of any part of the land required for the Project, that land, save where expressly stated otherwise, will be retained as part of the Order Land. This will enable NGG (and its successors) to acquire any third party interests that may subsist in the land which might otherwise delay, impede or prevent the implementation or operation of the Project. This is the approach recommended in the General Overview at page 6 of the CPO Guidance.
- With regard to Human Rights, Section 6 of the Human Rights Act 1998 prohibits public authorities from acting in a way which is incompatible with rights protected by the European Convention on Human Rights ("the Convention"). The position is summarised in paragraph 12 of the General Overview of the Guidance, which states that a compulsory purchase order should only be made where there is "a compelling case in the public interest". The Guidance makes it clear that an acquiring authority should be sure that the purposes for which it is seeking compulsory acquisition powers sufficiently justify interfering with the human rights of those with an interest in the land affected. In making this assessment, an acquiring authority should have regard, in particular, to the provisions of Article 1 of the First Protocol to the Convention, and in the case of dwelling, Article 8.

12.8 Article 1 of the First Protocol states that:

• "...Every natural or legal person is entitled to peaceful enjoyment of his possessions" and "no one shall be deprived of his possessions except in the public interest and subject to the conditions provided for by the law and by the general principles of international law...".

- Whilst owners and occupiers of the Order Land may be deprived of their property/interest in property if the Order is confirmed, this will be done in accordance with the law. NGG is only seeking the acquisition of the freehold title to the Order Land for new above ground infrastructure at Churchover Tee. The remainder of the Order Land is proposed to be affected by new rights only. The new rights sought by NGG have been separated into 'packages' based on their purpose and applied to specific plots, as appropriate. Some of the rights are only required for temporary purposes, such as the creation of construction compounds, and will only be exercised during the construction phase. Other rights will be permanent in nature, such as the right to keep installed, operate, repair and maintain the new sections of pipeline. The rights 'packages' have been tailored in this way to ensure that a proportionate approach to compulsory purchase is taken, and that the impact for affected landowners and occupiers is limited so far as reasonably practicable.
- 12.10 The Order is being promoted in the public interest as required by Article 1 of the First Protocol and the public benefits have been set out in detail earlier in this Statement. NGG considers that the Order will therefore strike the right balance between the public interest in the implementation of the Project and those private rights that will be affected by the Order.
- 12.11 Article 6 of the Convention provides that:
 - "In determining his civil rights and obligations... everyone is entitled to a fair and public hearing within a reasonable time by an independent and impartial tribunal established by law."
- 12.12 The Order has been extensively publicised and consultation has taken place with the community and key stakeholders in the region. All those affected by the Order will be notified, will have the right to make representations and objections to the Secretary of State, and objecting parties will have the right to be heard at a public inquiry. It has been held that statutory processes are in compliance with Article 6 of the Convention.
- 12.13 Those whose interests are acquired under the Order will also be entitled to compensation which will be payable in accordance with the Compulsory Purchase Compensation Code. The Compensation Code has been held to be compliant with Article 8 and Article 1 of the First Protocol to the Convention.
- 12.14 NGG has sought to keep any interference with the rights of those with interests in the Order Land to a minimum. The land within the Order has been limited to the minimum required for the Project infrastructure to be installed, operated and maintained.
- 12.15 The requirements of the Human Rights Act 1998 and the Convention, particularly the rights of property owners, have therefore been fully taken into account. There is a compelling case in the public interest for the Order to be made and confirmed, and the interference with the private rights of those affected that would be the inevitable result of the exercise of compulsory purchase powers conferred by the Order would be lawful, justified and proportionate.

Equality Act

- 12.16 NGG has, as a non-public body exercising public functions, had regard to the public sector equality duty set out in s149(1) of the Equality Act 2010 and has, in promoting the Order, and has undertaken a landowner engagement exercise as detailed in Appendix 2.
- 12.17 NGG has taken account of and considered receptors and effects on those receptors through its environmental assessment processes for the Project.
- 12.18 NGG does not currently consider that the Project will give rise to any impacts or differential impacts on persons who share a relevant protected characteristic as defined in the Equality

Act, or upon persons who do not share such relevant protected characteristic. However, the engagement process is ongoing and NGG's position will be continually monitored and should any persons be identified who may be adversely impacted by the Project, packages of assistance measures will be put in place as necessary so as to mitigate so far as practicable any identified activity that may have an adverse impact on these individuals.

- 13. Statement justifying extent of scheme to be disregarded for the purposes of assessing compensation in the 'no-scheme world'
- 13.1 Paragraph 196(v), Section 12, of the CPO Guidance requires a statement to be included in every statement of reasons which justifies the extent of the scheme to be disregarded for the purposes of assessing compensation in the 'no-scheme world'.
- 13.2 Section 6(A) of the Land Compensation Act 1961 ("LCA 1961") provides that "the noscheme principle is to be applied when assessing the value of land in order to work out how much compensation should be paid by the acquiring authority for the compulsory acquisition of the land". For the purposes of section 6(A), the "scheme" means the scheme of development underlying the acquisition.
- 13.3 Section 6 explains that the underlying scheme is to be the scheme provided for by the Order unless it is shown that the underlying scheme is a scheme larger than, but incorporating, the scheme provided for by that instrument.
- 13.4 The Order authorises the compulsory acquisition of land and rights needed for the Project. The Project is the "scheme" for the purposes of section 6(A).
- 14. Views of Government Departments
- 14.1 None.

15. Conclusion

- By virtue of section 9 and Schedule 3 of the 1986 Act, NGG may be authorised to purchase compulsorily land and rights in land.
- 15.2 Paragraph 12 of the CPO Guidance states that a compulsory purchase order should only be made where there is a compelling case in the public interest and explains that there are certain fundamental principles that a confirming minister should consider when deciding whether or not to confirm a compulsory purchase order. These fundamental principles are as follows:

That NGG as acquiring authority has a clear idea of how it intends to use the land (or rights over land) which it is proposing to acquire (paragraph 13 of the CPO Guidance)

- 15.3 Section 4 of this Statement explains that NGG considered the widest range of options which could meet its operational requirements and accommodate SHGCL's PARCA for increased capacity, irrespective of an initial view of their viability and produced a Strategic Options Report setting out its findings. It was concluded that there was a need to physically reinforce the existing NTS to meet the SHGCL PARCA requirement.
- 15.4 Following identification of the preferred strategic proposal, further technical studies were undertaken which included a process to identify the most appropriate routes for the two new sections of pipeline.
- 15.5 Section 5 of this Statement describes the infrastructure that will comprise the Project and how the land included in the Order will be used during construction and operation of the Project. Column 2 to the Schedule to the Order explains whether or not it is proposed to acquire land or new rights in respect of the numbered parcels of the Order Land. Where new rights are proposed to be acquired, the description identifies the name of the appropriate rights package. This shows that NGG has a clear idea of how it intends to use the land included in the Order.

- 15.6 All of the land and rights in land proposed to be acquired under the Order are required for the purpose of the Project and are reasonable and proportionate. Importantly, NGG is taking a proportionate approach to land acquisition, in line with policy and guidance, and does not propose to acquire any land or rights beyond those that are reasonably required.
- 15.7 NGG is acquiring rights over land as opposed to the freehold of it in all but one case (i.e. land at Churchover Tee). The new rights sought by NGG have been separated into 'packages' based on their purpose and applied to specific plots, as appropriate. Some of the rights are only required for temporary purposes, such as the creation of construction compounds, and will only be exercised during the construction phase. Other rights will be permanent in nature, such as the right to keep installed, operate, maintain and decommission the new sections of pipeline. The rights 'packages' have been tailored in this way to ensure that a proportionate approach to compulsory purchase is taken, and that the impact for affected landowners and occupiers is limited so far as reasonably practicable.

That the Project is unlikely to be blocked by any physical or legal impediments to implementation (paragraph 15 of the CPO Guidance)

- 15.8 As explained in section 9 of this Statement, express Planning Permission has been granted for part of the Project and permitted development rights are being relied upon for the remainder of it.
- 15.9 A number other consents/licences are required which are typical for development of the nature of the Project and NGG is familiar with the necessary scope of works to fulfil these. Should additional consents/licences be identified as being required as the Project's detailed design develops, NGG is confident that these will also be satisfactorily agreed with the relevant authorities'.
- 15.10 Interests in the Order Land held by or on behalf of a Crown entity are not to be acquired and have been expressly excluded from the Order.
- 15.11 There are not considered to be any physical or legal impediments to the implementation of the Project.

That all the necessary resources are likely to be available within a reasonable time-scale (paragraphs 13 and 14 of the CPO Guidance)

15.12 Section 11 of this Statement explains that NGGT is satisfied that the requisite funding is available to meet the construction and land acquisition/compulsory purchase compensation costs associated with the Project as and when required (including any advance payments and blight claims).

That the purposes for which the Order is made justify interfering with the human rights of those with an interest in the land affected and particular consideration should be given to the provisions of Article 1 of the First Protocol to the Convention and, in the case of a dwelling, Article 8 of the Convention (paragraph 12 of the CPO Guidance)

- 15.13 The Order is being promoted in the public interest. NGG considers that the Order will strike the right balance between the public interest in the implementation of the Project and those private rights that will be affected by the Order.
- 15.14 As explained in section 5 of this Statement, each plot of land described in the Order is required for the purposes of the Project.
- 15.15 Whilst owners and occupiers of the Order Land may be deprived of their property/interest in property if the Order is confirmed, this will be accordance with the law and NGG has adopted a proportionate approach in only seeking the acquisition of the freehold title to the Order Land in one specific circumstance i.e. for above ground infrastructure at Churchover Tee; the majority of the Order Land is proposed to be affected by new rights only.

- 15.16 Those whose interests are purchased under the Order will also be entitled to compensation which will be payable in accordance with the Compulsory Purchase Compensation Code. The Compensation Code has been held to be compliant with Article 8 and Article 1 of the First Protocol to the Convention.
- 15.17 The requirements of the Human Rights Act 1998 and the Convention, particularly the rights of property owners, have therefore been fully taken into account. There is a compelling case in the public interest for the Order to be made and confirmed, and the interference with the private rights of those affected that would be the inevitable result of the exercise of compulsory purchase powers conferred by the Order would be lawful, justified and proportionate.

That NGG has taken reasonable steps to acquire all of the land and rights included in the Order by agreement (paragraph 2 of the CPO Guidance).

- 15.18 NGG is committed to securing the necessary land and rights required for the Project by voluntary agreement if at all possible, and has made determined and persistent efforts to engage and negotiate with landowners. It has agreed 24 Heads of Terms for voluntary agreements out of a total of 27 required and legally exchanged two agreements at the time of writing.
- 15.19 In order to provide certainty that all the land and rights required for Project can be secured, it has been necessary for NGG to progress the Order in parallel with private treaty negotiations. This is envisaged by paragraph 2 of the CPO Guidance. However, NGG remains committed to continuing to progress negotiations and secure the necessary land and rights by agreement.
- 15.20 Accordingly, NGG considers that the criteria in the CPO Guidance are satisfied and that there is a compelling case in the public interest for the confirmation of the Order.

16. Further Information

16.1 **Project Enquiries**

Persons with general questions about the Project should please contact NGG's Community Relations Team on: **0800 319 6185** or by emailing: **wgnu@nationalgrid.com**

16.2 **Negotiation of acquisitions**

16.2.1 Owners and occupiers of land affected by the Project who wish to negotiate a voluntary agreement or discuss matters of compensation should contact NGG's appointed land agents, Fisher German by telephone on 07817119488 or by email to Joe.senior@fishergerman.co.uk.

16.3 Compensation

- 16.3.1 Provision is made by statute with regard to compensation for the compulsory acquisition of land and the depreciation in value of properties. More information is given in the series of booklets published by the Department for Housing, Communities and Local Government entitled "Compulsory Purchase and Compensation" listed below:
 - 16.3.1.1 Booklet No. 1 Compulsory Purchase Procedure.
 - 16.3.1.2 Booklet No. 2 Compensation to Business Owners and Occupiers.
 - 16.3.1.3 Booklet No. 3 Compensation to Agricultural Owners and Occupiers.
 - 16.3.1.4 Booklet No. 4 Compensation for Residential Owners and Occupiers.

- 16.3.1.5 Booklet No. 5 Reducing the Adverse Effects of Public Development: Mitigation Works.
- 16.3.2 The booklets are available to download for free online at: www.gov.uk/government/collections/compulsory-purchase-system-guidance
- 16.3.3 A copy of this Statement, the Order and maps are available for inspection at https://www.nationalgrid.com/gas-transmission/wqn#CPO.
- 16.3.4 The Order, Order Maps and Statement of Reasons can also be inspected at the following locations on the following days during the following times:

Tewkesbury Library, Sun Street, Tewkesbury, GL20 5NX

between 9:30 and 17:00 on Monday and Friday, 9:30 to 19:00 on Tuesday, and Thursday and 9:30 to 13:00 on Wednesday.

Llandeilo Library, Crescent Road, Llandeilo, SA19 6HN

between 10:00 and 18:00 on Tuesday and Friday, and 13:30 to 17:30 on Wednesday.

The Library is closed on Monday and Thursday and is closed between 13:00 and 14:00 on Tuesday and Friday.

Pontardawe Leisure Centre, Parc Ynysderw, Ffordd Parc Ynysderw, Pontardawe, Swansea SA8 4EG

between 9:00 and 17:00 on Monday to Friday.

Broadway Library, Leamington Road, Broadway, WR12 7DZ

between 9:30 and 16:30 on Monday and Wednesday.

The Library is closed on Tuesday, Thursday and Friday.

Evesham Library, Oat Street, Evesham, WR11 4PJ

between 9:30 and 19:00 on Tuesday and 9:30 and 17:00 on Monday, Wednesday, Thursday and Friday.

Rugby Library and Information Centre, Little Elborow Street, Rugby, CV21 3BZ

between 10:00 and 19:00 on Tuesday and 9:00 and 17:30 on Monday, Wednesday, Thursday and Friday.

Y Gaer, Glamorgan Street, Brecon, LD3 7DW

between 9:30 and 17:30 on Wednesday and 9:30 and 17:00 on Monday, Tuesday, Thursday and Friday.

The Museum admission closes at 16:30 on weekdays.

Pontarddulais Library, St Michael's Avenue, Pontarddulais, SA4 8TE

Between 9:00 and 13:00 and 13:30 and 17:30 Monday, Tuesday, Wednesday, and Friday and between 10:00 and 13:00 on Saturday.

The library is closed on Thursdays.

17. List of Documents

- 17.1 The Order, Order Schedule and Order Maps.
- 17.2 Planning Permission.
- 17.3 Department for Housing, Communities and Local Government's *Guidance on Compulsory Purchase process and The Crichel Down Rules* (July 2019).

Appendix 1- Land rights packages

Name of	Rights	Colour on
Rights	inigine.	maps
Package Pipeline	All rights necessary for the purposes of or incidental	Light Blue
Construction Rights	to the construction of the new gas pipeline and associated infrastructure/apparatus/equipment, including:	Light blue
	 a) to construct and install the gas pipeline and associated infrastructure/apparatus/equipment within, upon or over the land, including using trenchless techniques; 	
	b) to test and commission the pipeline and associated infrastructure/apparatus/equipment installed within, upon or over the land and to remedy initial faults and defects in it at any time prior to the date on which it is ready for commercial operation;	
	 c) to enter the land and carry out surveys and investigations, including aerial surveys (including the right to fly an unmanned aircraft over the land and to enter and retrieve and recover any such unmanned aircraft from the land); 	
	 d) to carry out archaeological works, environmental and/or ecological mitigation; 	
	 e) to carry out works required or permitted by a planning permission and/or consent or licences; 	
	f) to remove and replace, fell, trim or lop trees, bushes, crops and other vegetation, including the removal of hedgerows;	
	g) to erect and remove fencing;	
	h) to store and stockpile and where necessary use, manage and process plant, machinery, apparatus, and materials (including excavated material) and/or equipment;	
	 i) to access the land with or without vehicles, plant, machinery, apparatus, equipment, materials and personnel; 	
	j) to construct, lay down, use and remove access roads including any necessary temporary bridging, culverting or diversion of water courses and drains;	
	 k) to carry out de-watering and drainage works and install, alter, reinstate or remove land drainage systems; 	

- to discharge water into existing drains and watercourses;
- m) to protect and prevent damage to or interference with the pipeline or associated infrastructure/apparatus/equipment and the construction of the same;
- n) to install, adjust, alter and remove cathodic protection posts, aerial markers, field boundary markers and electricity cabinets;
- to prevent any works on or use of the land that would prevent access to the pipeline and associated infrastructure/apparatus/equipment;
- p) to erect, create, use and remove welfare facilities including toilets, cabins and offices and electricity generators;
- q) to install, use and remove artificial lighting;
- r) to install, use, alter, divert and remove services and utilities,

and rights to prevent any works on or use of the land that would prevent the exercise of the aforementioned rights.

Pipeline Rights

All rights necessary at all times for the purposes of or incidental to the retention, operation, inspection, testing, protection, maintenance, repair, renewal, alteration, upgrading, replacement, removal and decommissioning of the gas pipeline and associated infrastructure/apparatus/equipment, including:

- a) to retain, operate, inspect, test, maintain, repair, alter, adjust, replace, renew, re-lay, upgrade, make safe, dismantle, remove, render unusable or decommission the gas pipeline and associated infrastructure in upon or over the land;
- b) to take access with or without vehicles, personnel and plant, machinery, apparatus, equipment and materials for such purposes;
- c) to carry out de-watering and drainage works and install, keep installed, alter, reinstate or remove land drainage systems and to protect and prevent damage to or interference with the same;
- d) to enter the land and carry out surveys and investigations, including aerial surveys (including the right to fly an unmanned aircraft over the land and to enter and retrieve and recover any such unmanned aircraft from the land);
- e) to protect and prevent damage to or interference with the operation and maintenance of the gas pipeline and associated infrastructure/apparatus/equipment, including preventing any works on or changes to the use or

Singlehatched red

surface level of the land; preventing the planting of any trees, bushes or similar vegetation without the prior written consent of the acquiring authority and the right to remove any such tree, bush or similar vegetation planted without consent; and preventing the construction of any new building, structure or erection and the right to remove any such building, structure or erection built or erected without consent;

- f) of continuous vertical and lateral support for the pipeline and ancillary infrastructure/apparatus (if any);
- g) to adjust, alter and remove cathodic protection posts, aerial markers, field boundary markers and electricity cabinets and install replacement pipeline protection slabs;

The Pipeline Rights may be acquired over such part of the Order Land plots described in Table 1 of the Schedule to the Order as being subject to the acquisition of 'Pipeline Rights' as may be necessary PROVIDED THAT the 'rights corridor' within which the Pipeline Rights shall be acquired shall not exceed 24.4 metres PROVIDED FURTHER THAT the width restriction described above shall not apply to the acquisition of the access rights and drainage rights described at paragraphs b) and c) above respectively, which rights may be acquired over such part of the Order Land plots described in Table 1 of the Schedule to the Order as being subject to the acquisition of 'Pipeline Rights' as may be necessary.

Construction Compound Rights

All rights necessary to erect, create, use and remove a works compound for the purposes of or incidental to the construction of the new gas pipeline and associated infrastructure/apparatus/equipment, including rights to:

- a) erect, create, use, and remove cabins and offices, and welfare facilities including toilets and electricity generators;
- store, stockpile and where necessary use, manage and process plant, machinery, apparatus, materials (including excavated material) and/or equipment;
- c) access the land with or without vehicles, plant, machinery, apparatus, equipment, materials and personnel;
- d) fence, erect hoardings or signage or otherwise secure the compound;
- e) carry out de-watering and drainage works and install, alter or reinstate land drainage systems;

Green

discharge water into existing drains and watercourses; g) install, use and remove artificial lighting; h) install, use, alter, divert and remove services and utilities; carry out works to reinstate the land once the compound has been removed, and rights to prevent any works on or use of the land that would prevent the exercise of the aforementioned rights. **Lagoon Rights** All rights necessary for the purposes of or incidental **Purple** to creation, use and removal of temporary lagoons, including rights to: a) carry out works required or permitted by a consent or licences; b) erect, create, use and remove a works compound which may include cabins and offices, and welfare facilities including toilets and electricity generators; c) construct, lay down, use and remove access roads including any necessary temporary bridging, culverting or diversion of water courses and drains; d) store, stockpile and where necessary use, manage and process plant, machinery, apparatus, materials (including excavated material) and/or equipment; e) access the land with or without vehicles, plant, machinery, apparatus, equipment, materials and personnel; fence, erect hoardings or signage or otherwise secure the lagoon; g) carry out de-watering and drainage works and install, alter or reinstate land drainage systems; h) discharge water into existing drains and watercourses; install, use and remove artificial lighting; enter the land and carry out surveys and investigations, including aerial surveys (including the right to fly an unmanned aircraft over the land and to enter and retrieve and recover any such unmanned aircraft from the land); archaeological works, carry out environmental and/or ecological mitigation;

	I) remove and replace, fell, trim or lop trees, bushes, crops and other vegetation, including the removal of hedgerows, and rights to prevent any works on or use of the land that would prevent the exercise of the aforementioned rights.	
Construction Access Rights	All rights necessary to access the land and adjoining land for the purposes of constructing, installing, altering, inspecting and commissioning the new gas pipeline and associated infrastructure/apparatus/equipment with or without vehicles, plant, machinery, apparatus, equipment, materials and personnel, including rights to:	Yellow
	a) carry out works to facilitate such access including to construct, lay down, use and remove access roads including any necessary temporary bridging, culverting or diversion of water courses and drains; modifying road verges and junctions; installing, using, altering, diverting, and removing services and utilities;	
	b) carry out archaeological, environmental and/or ecological mitigation works;	
	c) remove and replace, fell, trim or lop trees, bushes, crops and other vegetation, including the removal of hedgerows;	
	d) fence, erect hoardings or signage or otherwise secure the access route;	
	e) carry out de-watering and drainage works and install, alter or reinstate land drainage systems;	
	f) discharge water into existing drains and watercourses,	
	and rights to prevent any works on or use of the land that would prevent the exercise of the aforementioned rights.	
Access Rights	All rights necessary at all times to access the land and adjoining land for the purposes of inspecting, maintaining, repairing, altering, renewing, replacing and removing or decommissioning the new gas pipeline and associated infrastructure/apparatus/equipment, with or without vehicles, plant, machinery, apparatus, equipment, materials and personnel, including rights to carry out works to facilitate such access, including rights to:	Orange
	a) construct, lay down, use and remove access roads including any necessary temporary bridging, culverting or diversion of water courses and drains;	

	b) modify road verges and junctions;	
	c) install, use, alter, divert, and remove services and utilities,	
	and rights to prevent any works on or use of the land that would prevent the exercise of the aforementioned rights.	
Drainage Rights	All rights necessary at all times to:	Dark blue
	(a) carry out de-watering and drainage works and to install, retain, operate, inspect, test, maintain, repair, renew, alter, upgrade, replace, reinstate or remove land drainage systems, including the right to access the land with or without vehicles, plant, machinery, apparatus, equipment, materials and personnel;	
	(b) prevent the carrying out of any works, excavations or other activities which could reasonably foreseeably damage or interfere with the operation and maintenance of, the land drainage systems;	
	(c) prevent any works on or use of the land that would prevent access to or maintenance of the land drainage systems, including the erection of any building or structure (whether temporary or permanent), or the storing or placing on the land of any goods, equipment or materials.	
Security Rights	Rights to:	Brown
	 a) prevent the erection of any buildings or structures, the placing or storage of any equipment or materials, the parking of any vehicles, the planting or growing of any trees, shrubs or other vegetation on, or the increase in the ground level of, the land, which would reasonably foreseeably enable fences on adjoining land to be scaled/breached; 	
	b) remove, fell, trim or lop trees, bushes and other vegetation.	

Appendix 2- Schedule of engagement

Full Name	Party Address	Correspondence	Agent
Mr R D Appleby, Mr J C Appleby, Ms G M Appleby, Ms E J Brady, Ms M R Lane.	C/o Carver Knowles	25.02.21 - Letter - Request to enter, survey access license 14.06.21 - Email to notify walkover survey. 04.08.21 - Letter updating on project and confirming lands rights will be required 22.10.21 - letter - issue of heads of heads of terms 05.11.21 - Email from agent providing initial comments on heads of terms 15.11.21 - Email additional comments received from agent on proposed terms 22.11.21 - Email from agent requesting extension to incentive period 26.11.21 - Email from agent advising of additional owners of the land 29.11.21 - Telephone call to agent requesting correspondence address's for additional owners 29.11.21 - Email providing additional owners correspondence address and response to understand what correspondence had been shared with the joint owners 01.12.21 - Email with 'appendix 1' from agent proposed to be annexed to the agreement 01.12.21 - Email to agent to confirm intention of the incentive period 02.12.21 - Telephone call discussing proposed terms 02.12.21 - Email from agent confirming receipt 03.12.21 - Email with agent confirming extension of the incentive period 03.12.21 - Email from agent raising concerns with the project 08.12.21 - Email from agent with additional comments on heads of terms and comparable evidence for land sales 09.12.21 - Telephone call with agent discussing proposed terms	Josh Balsdon - Carver Knowles

15.12.21 - Telephone call with
agent discussing proposed terms
17.12.21 - Email response with
further marked up heads of terms
and response on comparable
evidence provided
17.12.21 - Email from agent
clarifying evidence provided
22.12.21 - Email sent to agent with
code of practice and deed of grant
05.01.22 - Email from Agent
clarifying if document have been
issued directly to landowners and
response from FG
11.01.22 - Meeting with Agent to
discuss terms
12.01.22 - Email from agent with
comparable evidence schedule
17.01.22 - Email issuing amended
terms
19.01.22 - Email regarding HoT's
24.01.22 - Email from agent with
final comments on heads of terms
26.01.22 - Email issuing clean head
of terms for signature
28.01.22 - Email from agent
regarding solicitors fees
01.02.22 - Email with Signed heads
of terms received
09.03.22 - Email from agent
requesting update on solicitors
instruction
19.04.22 - Email to notify of
proposed walkover
13.05.22 - Email regarding GI
surveys
25.05.22 - Email to agent
regarding walkover survey.
24.06.22 - Email regarding GI
compound area.
28.06.22 - Email to discuss
compound area.
19.07.22 - Email to agent in
relation to RFI letter.
29.07.22 - Email to agent to update
on progress with GI surveys.
10.08.22 - Email to agent to update
10.00.22 - Linali to agent to update
on progress with GI surveys
on progress with GI surveys.
22.08.22 - Email regarding water
22.08.22 - Email regarding water monitoring equipment.
22.08.22 - Email regarding water monitoring equipment. 03.10.2022 - Email to agent
22.08.22 - Email regarding water monitoring equipment.

	-		De OD DI Latta Barrier	
			25.02.21 - Letter - Request to	
			enter, survey access license	
			01.09.21 - Letter - Further request	
			to enter survey access license 21.04.21 - Returned license for	
			surveys	
			21.04.21 - Email from agent	
			confirming instruction	
			11.05.21 - email from agent	
			additionally confirming instruction	
			14.06.22 - Email to notify walkover	
			survey.	
			04.08.21 - Letter updating on	
			project and confirming lands rights	
			will be required	
			22.10.21 - letter - issue of heads of	
			heads of terms	
			05.11.21 - Email from agent	
			providing initial comments on	
			heads of terms	
			15.11.21 - Email additional	
			comments received from agent on	
			proposed terms	
			22.11.21 - Email from agent	
			requesting extension to incentive	
	Top farm	Cottage,	period	
Richard Appleby	Main	street,	26.11.21- Email from agent with proposed amended terms and	Josh Balsdon -
	Bretforton.		updated plan	Carver Knowles
			01.12.21 - Email with 'appendix 1'	
			from agent proposed to be annexed	
			to the agreement	
			02.12.21 - Telephone call	
			discussing proposed terms	
			02.12.21 - Telephone call from	
			agent requesting justification for	
			working area	
			03.12.21 - Email with agent	
			confirming extension of the	
			incentive period	
			03.12.21 - Letter from agent	
			raising concerns with the project	
			06.12.21 - Email to agent providing	
			plan of proposed construction	
			compound area and response from	
			agent requesting more information	
			08.12.21 - Email from agent with additional comments on heads of	
			terms and comparable evidence for	
			land sales	
			09.12.21 - Telephone call with	
			agent discussing proposed terms	
			15.12.21 - Telephone call with	
			agent discussing proposed terms	
			17.12.22 - letter issuing occupier	

consent form
17.01.22 - Email issuing amended
terms
17.12.21 - Email response with
further marked up heads of terms
and response on comparable
evidence provided
17.12.21 - Email from agent
clarifying evidence provided
22.12.21 - Email sent to agent with
code of practice and deed of grant
05.01.22 - Email from Agent
clarifying if document have been
issued directly to landowners and
response from FG
11.01.22 - Meeting with Agent to
discuss terms
12.01.22 - Email from agent with
comparable evidence schedule
19.01.22 - Email regarding HoT's
20.01.22 - Meeting with
20.01.22 - Meeting with landowner, agent, NG and FG
24.01.22 - email from agent with
final amendments to the heads of
terms
26.01.22 - Email with issue of
finalised heads of terms
27.01.22 - Email from agent
confirming Occupiers consent is
acceptable
28.01.22 - Email from agent
regarding solicitors fees
31.01.22 - Email receipt of occupier
consent form
01.02.22 - Email with Signed heads
01.02.22 - Email with Signed heads
01.02.22 - Email with Signed heads of terms
01.02.22 - Email with Signed heads of terms 09.02.22 - Email regarding bank details
01.02.22 - Email with Signed heads of terms 09.02.22 - Email regarding bank details 14.02.22 - Emails regarding
01.02.22 - Email with Signed heads of terms 09.02.22 - Email regarding bank details 14.02.22 - Emails regarding invoices
01.02.22 - Email with Signed heads of terms 09.02.22 - Email regarding bank details 14.02.22 - Emails regarding invoices 03.03.22 - Emails regarding
01.02.22 - Email with Signed heads of terms 09.02.22 - Email regarding bank details 14.02.22 - Emails regarding invoices 03.03.22 - Emails regarding payments
01.02.22 - Email with Signed heads of terms 09.02.22 - Email regarding bank details 14.02.22 - Emails regarding invoices 03.03.22 - Emails regarding payments 09.03.22 - Email from agent
01.02.22 - Email with Signed heads of terms 09.02.22 - Email regarding bank details 14.02.22 - Emails regarding invoices 03.03.22 - Emails regarding payments 09.03.22 - Email from agent requesting update on solicitors
01.02.22 - Email with Signed heads of terms 09.02.22 - Email regarding bank details 14.02.22 - Emails regarding invoices 03.03.22 - Emails regarding payments 09.03.22 - Email from agent requesting update on solicitors instruction
01.02.22 - Email with Signed heads of terms 09.02.22 - Email regarding bank details 14.02.22 - Emails regarding invoices 03.03.22 - Emails regarding payments 09.03.22 - Email from agent requesting update on solicitors instruction 19.04.22 - Email to notify of
01.02.22 - Email with Signed heads of terms 09.02.22 - Email regarding bank details 14.02.22 - Emails regarding invoices 03.03.22 - Emails regarding payments 09.03.22 - Email from agent requesting update on solicitors instruction 19.04.22 - Email to notify of proposed walkover
01.02.22 - Email with Signed heads of terms 09.02.22 - Email regarding bank details 14.02.22 - Emails regarding invoices 03.03.22 - Emails regarding payments 09.03.22 - Email from agent requesting update on solicitors instruction 19.04.22 - Email to notify of
01.02.22 - Email with Signed heads of terms 09.02.22 - Email regarding bank details 14.02.22 - Emails regarding invoices 03.03.22 - Emails regarding payments 09.03.22 - Email from agent requesting update on solicitors instruction 19.04.22 - Email to notify of proposed walkover
01.02.22 - Email with Signed heads of terms 09.02.22 - Email regarding bank details 14.02.22 - Emails regarding invoices 03.03.22 - Emails regarding payments 09.03.22 - Email from agent requesting update on solicitors instruction 19.04.22 - Email to notify of proposed walkover 12.05.22 - Email to arrange GI
01.02.22 - Email with Signed heads of terms 09.02.22 - Email regarding bank details 14.02.22 - Emails regarding invoices 03.03.22 - Emails regarding payments 09.03.22 - Email from agent requesting update on solicitors instruction 19.04.22 - Email to notify of proposed walkover 12.05.22 - Email to arrange GI surveys
01.02.22 - Email with Signed heads of terms 09.02.22 - Email regarding bank details 14.02.22 - Emails regarding invoices 03.03.22 - Emails regarding payments 09.03.22 - Email from agent requesting update on solicitors instruction 19.04.22 - Email to notify of proposed walkover 12.05.22 - Email to arrange GI surveys 13.05.22 - Email regarding GI
01.02.22 - Email with Signed heads of terms 09.02.22 - Email regarding bank details 14.02.22 - Emails regarding invoices 03.03.22 - Emails regarding payments 09.03.22 - Email from agent requesting update on solicitors instruction 19.04.22 - Email to notify of proposed walkover 12.05.22 - Email to arrange GI surveys 13.05.22 - Email regarding GI surveys 24.05.22 - Email to discuss GI
01.02.22 - Email with Signed heads of terms 09.02.22 - Email regarding bank details 14.02.22 - Emails regarding invoices 03.03.22 - Emails regarding payments 09.03.22 - Email from agent requesting update on solicitors instruction 19.04.22 - Email to notify of proposed walkover 12.05.22 - Email to arrange GI surveys 13.05.22 - Email regarding GI surveys 24.05.22 - Email to discuss GI surveys
01.02.22 - Email with Signed heads of terms 09.02.22 - Email regarding bank details 14.02.22 - Emails regarding invoices 03.03.22 - Emails regarding payments 09.03.22 - Email from agent requesting update on solicitors instruction 19.04.22 - Email to notify of proposed walkover 12.05.22 - Email to arrange GI surveys 13.05.22 - Email regarding GI surveys 24.05.22 - Email to discuss GI

		13.07.22 - Email correspondence to agent regarding GI works. 29.07.22 - Email to agent regarding GI surveys. 10.08.22 - Email to agent regarding GI surveys. 22.08.22 - Email regarding water monitoring equipment. 03.10.2022 - Email to agent regarding progression of the voluntary agreement.	
James Appleby	Bretforton House Farm, Main Street, Bretforton, Evesham, Worcestershire, WR11 7JH	25.02.21 - Letter - Request to enter, survey access license 06.05.21 - Email from Agent confirming instruction and response regarding contact address 07.05.21 - Email from agent clarifying address details 30.11.21 - Email arranging site meeting 03.12.21 - Meeting with landowners agent, tenants and agent to discuss the project 03.12.21 - Letter from agent raising concerns with the project 17.01.22 - Email issuing amended terms 27.01.22 - Email from agent confirming Occupiers consent is acceptable 31.01.22 - Email with signed occupier consent form 12.05.22 - Email to arrange GI surveys 13.05.22 - Email regarding GI surveys 13.07.22 - Email to agent regarding GI surveys.	Josh Balsdon - Carver Knowles
Worcestershire County Council	County Hall Spetchley Road Worcester WR5 2NP	25.02.21 - Letter - Request to enter, survey access license 09.07.21 - Email with completed survey access license returned and bank detail confirmation 04.08.21 - Email - RFI correspondence received 04.08.21 - Letter updating on project and confirming lands rights will be required 09.09.21 - Email from agent regarding payment of invoice 22.10.21 - Letter / email - issue of heads of voluntary terms	Rachel Howes - Internal Surveyor

02.11.21 - Email regarding land
next to A44
25.11.21 - Email follow up on
heads of terms issued
30.11.21 - Email revised heads of
terms issued to reflect inclusion of
land of the A44 07.12.21 - Email following up on
terms issued
10.12.21 - Email from agent to
arrange meeting
13.12.21 - Email to agent
confirming meeting
14.12.21 - Meeting with agent to
discuss the heads of terms
27.01.22 - Email following up with
amendments to terms following the
meeting
08.02.22 - Telephone call
regarding terms
10.02.22 - Email to follow up on
terms issued 18.02.22 - Email response from the
agent on revisions to the heads of
terms
25.02.22 - Email confirming
amendments and issuing amended
terms
07.03.22 - Telephone call
07.03.22 - Telephone call regarding terms
07.03.22 - Telephone call regarding terms 08.03.22 - Email from agent
07.03.22 - Telephone call regarding terms 08.03.22 - Email from agent regarding payment of fees
07.03.22 - Telephone call regarding terms 08.03.22 - Email from agent regarding payment of fees 18.03.22 - Email to agent
07.03.22 - Telephone call regarding terms 08.03.22 - Email from agent regarding payment of fees 18.03.22 - Email to agent regarding payment of license fees
07.03.22 - Telephone call regarding terms 08.03.22 - Email from agent regarding payment of fees 18.03.22 - Email to agent regarding payment of license fees and issue of updated terms
07.03.22 - Telephone call regarding terms 08.03.22 - Email from agent regarding payment of fees 18.03.22 - Email to agent regarding payment of license fees and issue of updated terms 23.03.22 - Email to agent
07.03.22 - Telephone call regarding terms 08.03.22 - Email from agent regarding payment of fees 18.03.22 - Email to agent regarding payment of license fees and issue of updated terms 23.03.22 - Email to agent regarding upcoming surveys
07.03.22 - Telephone call regarding terms 08.03.22 - Email from agent regarding payment of fees 18.03.22 - Email to agent regarding payment of license fees and issue of updated terms 23.03.22 - Email to agent regarding upcoming surveys 01.04.22 - Email to agent
07.03.22 - Telephone call regarding terms 08.03.22 - Email from agent regarding payment of fees 18.03.22 - Email to agent regarding payment of license fees and issue of updated terms 23.03.22 - Email to agent regarding upcoming surveys 01.04.22 - Email to agent regarding payment date
07.03.22 - Telephone call regarding terms 08.03.22 - Email from agent regarding payment of fees 18.03.22 - Email to agent regarding payment of license fees and issue of updated terms 23.03.22 - Email to agent regarding upcoming surveys 01.04.22 - Email to agent
07.03.22 - Telephone call regarding terms 08.03.22 - Email from agent regarding payment of fees 18.03.22 - Email to agent regarding payment of license fees and issue of updated terms 23.03.22 - Email to agent regarding upcoming surveys 01.04.22 - Email to agent regarding payment date 11.04.22 - Email from agent with
07.03.22 - Telephone call regarding terms 08.03.22 - Email from agent regarding payment of fees 18.03.22 - Email to agent regarding payment of license fees and issue of updated terms 23.03.22 - Email to agent regarding upcoming surveys 01.04.22 - Email to agent regarding payment date 11.04.22 - Email from agent with further amendments to the heads
07.03.22 - Telephone call regarding terms 08.03.22 - Email from agent regarding payment of fees 18.03.22 - Email to agent regarding payment of license fees and issue of updated terms 23.03.22 - Email to agent regarding upcoming surveys 01.04.22 - Email to agent regarding payment date 11.04.22 - Email from agent with further amendments to the heads of terms and response with confirmation of amendments 12.04.22 - Email from agent
o7.03.22 - Telephone call regarding terms o8.03.22 - Email from agent regarding payment of fees 18.03.22 - Email to agent regarding payment of license fees and issue of updated terms 23.03.22 - Email to agent regarding upcoming surveys o1.04.22 - Email to agent regarding payment date 11.04.22 - Email from agent with further amendments to the heads of terms and response with confirmation of amendments 12.04.22 - Email from agent regarding additional amendment to
07.03.22 - Telephone call regarding terms 08.03.22 - Email from agent regarding payment of fees 18.03.22 - Email to agent regarding payment of license fees and issue of updated terms 23.03.22 - Email to agent regarding upcoming surveys 01.04.22 - Email to agent regarding payment date 11.04.22 - Email from agent with further amendments to the heads of terms and response with confirmation of amendments 12.04.22 - Email from agent regarding additional amendment to the terms
o7.03.22 - Telephone call regarding terms o8.03.22 - Email from agent regarding payment of fees 18.03.22 - Email to agent regarding payment of license fees and issue of updated terms 23.03.22 - Email to agent regarding upcoming surveys o1.04.22 - Email to agent regarding payment date 11.04.22 - Email from agent with further amendments to the heads of terms and response with confirmation of amendments 12.04.22 - Email from agent regarding additional amendment to the terms 13.04.22 - Email to agent
o7.03.22 - Telephone call regarding terms o8.03.22 - Email from agent regarding payment of fees 18.03.22 - Email to agent regarding payment of license fees and issue of updated terms 23.03.22 - Email to agent regarding upcoming surveys o1.04.22 - Email to agent regarding payment date 11.04.22 - Email from agent with further amendments to the heads of terms and response with confirmation of amendments 12.04.22 - Email from agent regarding additional amendment to the terms 13.04.22 - Email to agent responding to additional
o7.03.22 - Telephone call regarding terms o8.03.22 - Email from agent regarding payment of fees 18.03.22 - Email to agent regarding payment of license fees and issue of updated terms 23.03.22 - Email to agent regarding upcoming surveys o1.04.22 - Email to agent regarding payment date 11.04.22 - Email from agent with further amendments to the heads of terms and response with confirmation of amendments 12.04.22 - Email from agent regarding additional amendment to the terms 13.04.22 - Email to agent responding to additional amendment
o7.03.22 - Telephone call regarding terms o8.03.22 - Email from agent regarding payment of fees 18.03.22 - Email to agent regarding payment of license fees and issue of updated terms 23.03.22 - Email to agent regarding upcoming surveys o1.04.22 - Email to agent regarding payment date 11.04.22 - Email from agent with further amendments to the heads of terms and response with confirmation of amendments 12.04.22 - Email from agent regarding additional amendment to the terms 13.04.22 - Email to agent responding to additional amendment 14.04.22 - Email from agent
o7.03.22 - Telephone call regarding terms o8.03.22 - Email from agent regarding payment of fees 18.03.22 - Email to agent regarding payment of license fees and issue of updated terms 23.03.22 - Email to agent regarding upcoming surveys o1.04.22 - Email to agent regarding payment date 11.04.22 - Email from agent with further amendments to the heads of terms and response with confirmation of amendments 12.04.22 - Email from agent regarding additional amendment to the terms 13.04.22 - Email to agent responding to additional amendment 14.04.22 - Email from agent confirming approval of terms and
or.o3.22 - Telephone call regarding terms os.o3.22 - Email from agent regarding payment of fees 18.o3.22 - Email to agent regarding payment of license fees and issue of updated terms 23.o3.22 - Email to agent regarding upcoming surveys os.o4.22 - Email to agent regarding payment date 11.o4.22 - Email from agent with further amendments to the heads of terms and response with confirmation of amendments 12.o4.22 - Email from agent regarding additional amendment to the terms 13.o4.22 - Email to agent responding to additional amendment 14.o4.22 - Email from agent confirming approval of terms and confirmation back of legal
o7.03.22 - Telephone call regarding terms o8.03.22 - Email from agent regarding payment of fees 18.03.22 - Email to agent regarding payment of license fees and issue of updated terms 23.03.22 - Email to agent regarding upcoming surveys o1.04.22 - Email to agent regarding payment date 11.04.22 - Email from agent with further amendments to the heads of terms and response with confirmation of amendments 12.04.22 - Email from agent regarding additional amendment to the terms 13.04.22 - Email to agent responding to additional amendment 14.04.22 - Email from agent confirming approval of terms and confirmation back of legal instruction
or.o3.22 - Telephone call regarding terms os.o3.22 - Email from agent regarding payment of fees 18.o3.22 - Email to agent regarding payment of license fees and issue of updated terms 23.o3.22 - Email to agent regarding upcoming surveys os.o4.22 - Email to agent regarding payment date 11.o4.22 - Email from agent with further amendments to the heads of terms and response with confirmation of amendments 12.o4.22 - Email from agent regarding additional amendment to the terms 13.o4.22 - Email to agent responding to additional amendment 14.o4.22 - Email from agent confirming approval of terms and confirmation back of legal

		09.05.22 - Email to discuss UXO survey 13.05.22 - Email to provide copy of RoC prior to UXO survey 25.05.22 - Email regarding walkover survey 14.07.22 - Email to agent regarding GI surveys. 19.08.22 - Email to confirm completion of GI surveys.	
Chris Dowdeswell	Larkborough Farm	11.04.22 - Telephone call to discuss survey access 09.05.22 - Telephone call to discuss survey. 09.05.22 - Email to confirm survey access 12.05.22 - Email to arrange access for GI surveys 25.05.22 - Email regarding GI surveys 28.06.22 - Email regarding GI surveys 01.07.22 - Email to tenant regarding walkover surveys. 16.08.22 - Call to tenant. 18.08.22 - Call to tenant. 09.09.22 - Call to tenant.	
William Francis Edward Hall John Robert Francis Hall Dominic James Morris Hall Alice Louisa Hall	Drove House Newtown Broad Chalke Salisbury SP5 5DS	25.02.21 - Letter - Request to enter, survey access license 26.03.21 - Telephone call and email to agent regarding instruction and tenant 04.08.21 - Letter updating on project and confirming lands rights will be required 08.09.22 - Email to agent regarding option agreement. 04.08.21 - Email from agent confirming receipt of copy 22.10.21 - letter - issue of heads of heads of terms 17.11.21 - Telephone call with agent regarding the terms 29.11.21 - Email / Telephone call to arrange site meeting and mapping request of existing pipes 30.11.21 - Email arranging site meeting 01.12.21 - Email to agent seeking clarity on tenant details 02.12.21 - Email from agent regarding tenant details 03.12.21 - Meeting with	Ben Juckes - Juckes Asset Management

	T	I landamana a sast	T
		landowners agent, tenants and	
		agent to discuss the project	
		22.12.21 - Email from agent	
		regarding extension to incentive	
		period	
		07.01.22 - Telephone call	
		discussing terms	
		24.01.22 - Telephone call	
		discussing terms	
		26.01.22 - Email / Telephone call	
		from agent regarding future land	
		rights	
		28.01.22 - Telephone call to	
		discuss terms	
		02.02.22 - Meeting with agent to	
		discuss terms	
		10.02.22 - Email to agent	
		regarding amended terms	
		11.02.22 - Email to agent clarifying	
		terms and response from agent on	
		terms	
		14.02.22 - Email from agent	
		regarding additional query raised	
		18.02.22 - Email from agent	
		confirming approval of terms and	
		response back on terms	
		23.03.22 - Email to agent	
		requesting access for UXO surveys	
		28.04.22 - Telephone call with	
		agent to update on the project	
		16.06.22 - Telephone call with	
		agent to discuss land referencing	
		and legal progress 25.05.22 - Email to notify GI	
		,	
		surveys	
		25.05.22 - Email to agent to	
		discuss GI surveys	
		26.05.22 - Email to agent to notify	
		of walkover survey	
		08.08.22 - Email from agent	
		regarding completion of legal	
		agreement and fees and response	
		12.08.22 - Email from agent	
		regarding fees and completion of	
		legal documents	
		08.09.22 - Email to agent	
		regarding fees.	
		21.09.22 - Email to agent	
		regarding fees.	
	10 1 - 1	31.08.22 - Telephone call from	
Ian Miles	1 Saunders Road	landowners solicitor to confirm	
	Salford Priors	change of ownership	
	1	3	l .

	-		
	Evesham	02.09.22 - Telephone call with	
	WR11 8XQ	landowner to introduce the project	
		09.09.22 - Site meeting with	
		landowner to discuss the project	
		and GI works	
		15.09.22 - Letter and heads of	
		terms issued to landowner	
		27.09.22 - Letter containing all	
		printed scheme information	
		printed scrieme information	
		25.02.21 - Letter - Request to	
		enter, survey access license	
		01.09.21 - Letter - Further request	
		•	
		to enter survey access license	
		04.08.21 - Letter updating on	
		project and confirming lands rights	
		will be required	
		09.08.21 - Telephone call following	
		issue of letter	
		08.09.21 - Telephone call with	
		landowner to discuss the project	
		09.09.21 - Email providing	
		additional information on the	
		proposed project	
		09.09.21 - Email from landowner	
		confirming compensation and	
		<u> </u>	
		proposed sale of the land	
		14.10.21 - Telephone call to	
	t/a Trioscape	discuss scheme and requirements	
Douglas John	Trioscape Garden	within owned land	
Wilson	Centre	22.10.21 - Letter and email with	
Richard Mitchell	Highleadon	proposed heads of terms	Josh Balsdon -
	_	01.11.21 - Telephone call to	Carver Knowles
		discuss land sale and terms	
Lynch	Gloucestershire	proposed	
	GL18 1HQ	18.11.21 - Telephone call to	
		discuss progress of sale and values	
		of land	
		03.12.21 - Letter from agent	
		raising concerns with the project	
		06.12.21 - Telephone call to	
		understand update on proposed	
		land sale	
		09.12.21 - Telephone call with	
		agent discussing proposed terms	
		09.12.21 - Email from agent	
		confirming instruction	
		15.12.21 - Telephone call with	
		agent discussing proposed terms	
		16.12.21 - Email to agent providing	
		previous correspondence	
		17.12.21 - Telephone call to get	
		update on sale and heads of terms	
		proposed	
		17.12.21 - Email response with	

further marked up heads of terms and response on comparable evidence provided 22.1.2.21 - Email sent to agent with code of practice and deed of grant 05.01.22 - Email from Agent clarifying if document have been issued directly to landowners and response from FG 11.01.22 - Meeting with Agent to discuss terms 12.01.22 - Email from agent with comparable evidence schedule 14.01.22 - Email from agent with amended Lynch's terms 17.01.22 - Email from agent with amended Lynch's terms 17.01.22 - Email from agent with amended Lynch's terms and land use 27.01.22 - Email for magent with agent to discuss terms 27.01.22 - Email from agent with updated terms 28.01.22 - Email from agent regarding solicitors fees 01.02.22 - Email from agent regarding solicitors fees 01.02.22 - Email from agent regarding solicitors fee quote 04.02.22 - Email from agent confirming heads of terms are agreed and response to confirm legal instruction and costs. 09.03.22 - Email from agent requesting update on solicitors instruction 19.04.22 - Email from agent requesting update on solicitors instruction 19.04.22 - Email to notify of proposed walkover 12.05.22 - Email to agent regarding access rights and land sale 10.08.22 - Email to arrange access for GI surveys 04.08.22 - Tell call with landowner regarding GI surveys 18.08.22 - Phone call with agent regarding GI surveys. 18.08.22 - Email to agent regarding GI surveys. 25.02.21 - Letter - Request to enter, survey access license 21.05.22 - Returned license for Email content is content.			
evidence provided 22.12.21 - Email sent to agent with code of practice and deed of grant 05.01.22 - Email from Agent clarifying if document have been issued directly to landowners and response from FG 11.01.22 - Meeting with Agent to discuss terms 12.01.22 - Email from agent with comparable evidence schedule 14.01.22 - Email from agent with amended Lynch's terms 17.01.22 - Email from agent with amended Lynch's terms 18.01.22 - Meeting with landowner and agent to discuss terms and land use 27.01.22 - Email to agent with updated terms 28.01.22 - Email from agent regarding solicitors fees 01.02.22 - Email from agent regarding solicitors fees 01.02.22 - Email from agent regarding solicitors fee quote 04.02.22 - Email from agent regarding solicitors fee quote 04.02.22 - Email from agent regarding solicitors fee quote 04.02.22 - Email from agent regarding solicitors fee quote 04.02.22 - Email from agent regarding solicitors fee quote 04.02.22 - Email from agent regarding solicitors fee quote 04.02.22 - Email from agent regarding solicitors fee quote 04.02.22 - Email from agent regarding solicitors fee quote 04.02.22 - Email from agent regarding agent regarding agent requesting update on solicitors instruction 19.04.22 - Email to notify of proposed walkover 12.05.22 - Email to rarange access for GI surveys 04.08.22 - Tell call with landowner regarding GI surveys. 18.08.22 - Phone call with agent regarding GI surveys. 18.08.22 - Email to agent regarding GI surveys. 19.02.22 - Email to agent regarding		further marked up heads of terms	
22.12.21 - Email sent to agent with code of practice and deed of grant 05.01.22 - Email from Agent clarifying if document have been issued directly to landowners and response from FG 11.01.22 - Meeting with Agent to discuss terms 12.01.22 - Email from agent with comparable evidence schedule 14.01.22 - Email issuing amended terms 17.01.22 - Email issuing amended terms 18.01.22 - Email issuing amended terms 18.01.22 - Meeting with landowner and agent to discuss terms and land use 27.01.22 - Telephone call with agent to discuss terms 27.01.22 - Email from agent regarding solicitors fees 01.02.22 - Email from agent regarding solicitors fees 01.02.22 - Email from agent regarding solicitors fees 01.02.22 - Email from agent confirming heads of terms are agreed and response to confirm legal instruction 01.03.22 - Email from agent requesting update on solicitors instruction 19.04.22 - Email from agent requesting update on solicitors instruction 19.04.22 - Email to notify of proposed walkover 12.05.22 - Email to notify of proposed walkover 12.05.22 - Email to agent regarding access rights and land sale 10.08.22 - Email to agent regarding GI surveys. 18.08.22 - Phone call with agent regarding GI surveys. 18.08.22 - Email to agent regarding GI surveys. 25.02.21 - Letter - Request to enter, survey access license for Charles Daniell - CP Daniells		and response on comparable	
code of practice and deed of grant 05.01.22 - Email from Agent clarifying if document have been issued directly to landowners and response from FG 11.01.22 - Meeting with Agent to discuss terms 12.01.22 - Email from agent with comparable evidence schedule 14.01.22 - Email from agent with amended Lynch's terms 17.01.22 - Email issuing amended terms 18.01.22 - Meeting with landowner and agent to discuss terms 18.01.22 - Email issuing amended terms 27.01.22 - Telephone call with agent to discuss terms 27.01.22 - Email to agent with updated terms 27.01.22 - Email from agent regarding solicitors fees 01.02.22 - Email from agent regarding solicitors fee 04.02.22 - Email from agent regarding solicitors fee quote 04.02.22 - Email from agent regarding solicitors fee quote 04.02.22 - Email from agent regarding and response to confirm legal instruction 01.03.22 - Email from agent requesting update on solicitors instruction 19.04.22 - Email to notify of proposed walkover 12.05.22 - Email to agent requesting update on solicitors instruction 19.04.22 - Email to agent requesting GI surveys. 04.08.22 - Tell call with landowner regarding GI surveys. 18.08.22 - Email to agent regar		evidence provided	
o5.01.22 - Email from Agent clarifying if document have been issued directly to landowners and response from FG 11.01.22 - Meeting with Agent to discuss terms 12.01.22 - Email from agent with comparable evidence schedule 14.01.22 - Email from agent with amended Lynch's terms 17.01.22 - Email issuing amended terms 18.01.22 - Meeting with landowner and agent to discuss terms and land use 27.01.22 - Telephone call with agent to discuss terms 27.01.22 - Email to agent with updated terms 28.01.22 - Email from agent regarding solicitors fees 01.02.22 - Email from agent regarding solicitors fee quote 04.02.22 - Email from agent confirming heads of terms are agreed and response to confirm legal instruction 01.03.22 - Email from agent requesting update on solicitors instruction 01.03.22 - Email from agent requesting update on solicitors instruction 19.04.22 - Email to notify of proposed walkover 12.05.22 - Email to agent regarding access for GI surveys 04.08.22 - Tell call with landowner regarding access rights and land sale 10.08.22 - Email to agent regarding GI surveys. 18.08.22 - Phone call with agent regarding GI surveys. 18.08.22 - Email to agent regarding GI surveys.		22.12.21 - Email sent to agent with	
clarifying if document have been issued directly to landowners and response from FG 11.01.22 - Meeting with Agent to discuss terms 12.01.22 - Email from agent with comparable evidence schedule 14.01.22 - Email from agent with amended Lynch's terms 17.01.22 - Email issuing amended terms 18.01.22 - Meeting with landowner and agent to discuss terms and land use 27.01.22 - Telephone call with agent to discuss terms 27.01.22 - Email to agent with updated terms 28.01.22 - Email from agent regarding solicitors fees 01.02.22 - Email from agent regarding solicitors fees 01.02.22 - Email from agent regarding solicitors fee quote 04.02.22 - Email from agent confirming heads of terms are agreed and response to confirm legal instruction 01.03.22 - Email rom agent requesting update on solicitors instruction and costs. 09.03.22 - Email from agent requesting update on solicitors instruction and costs. 09.03.22 - Email to notify of proposed walkover 12.05.22 - Email to arrange access for GI surveys 04.08.22 - Temail to arrange access for GI surveys 04.08.22 - Temail to agent regarding GI surveys. 18.08.22 - Email to agent regarding GI surveys.		code of practice and deed of grant	
issued directly to landowners and response from FG 11.01.22 - Meeting with Agent to discuss terms 12.01.22 - Email from agent with comparable evidence schedule 14.01.22 - Email from agent with amended Lynch's terms 17.01.22 - Email ssuing amended terms 18.01.22 - Meeting with landowner and agent to discuss terms and land use 27.01.22 - Telephone call with agent to discuss terms 27.01.22 - Email from agent with updated terms 28.01.22 - Email from agent regarding solicitors fees 01.02.22 - Email from agent regarding solicitors fees 01.02.22 - Email from agent regarding solicitor fee quote 04.02.22 - Email from agent confirming heads of terms are agreed and response to confirm legal instruction 01.03.22 - Email regarding legal instruction and costs. 09.03.22 - Email from agent requesting update on solicitors instruction 19.04.22 - Email to notify of proposed walkover 12.05.22 - Email to notify of proposed walkover 12.05.22 - Email to agent regarding access for GI surveys 04.08.22 - Tell call with landowner regarding access rights and land sale 10.08.22 - Email to agent regarding GI surveys. 18.08.22 - Phone call with agent regarding GI surveys. 18.08.22 - Phone call with agent regarding GI surveys. 18.08.22 - Email to agent regarding GI surveys.		05.01.22 - Email from Agent	
response from FG 11.01.22 - Meeting with Agent to discuss terms 12.01.22 - Email from agent with comparable evidence schedule 14.01.22 - Email from agent with amended Lynch's terms 17.01.22 - Email issuing amended terms 18.01.22 - Meeting with landowner and agent to discuss terms and land use 27.01.22 - Email to agent with updated terms 28.01.22 - Email to agent with updated terms 28.01.22 - Email from agent regarding solicitors fees 01.02.22 - Email from agent regarding solicitor fee quote 04.02.22 - Email from agent confirming heads of terms are agreed and response to confirm legal instruction 01.03.22 - Email regarding legal instruction and costs. 09.03.22 - Email from agent requesting update on solicitors instruction 19.04.22 - Email to arrange access for GI surveys 04.08.22 - Email to arrange access for GI surveys 04.08.22 - Email to agent regarding GI surveys. 18.08.22 - Email to agent regarding GI surveys. 25.02.21 - Letter - Request to enter, survey access license 21.05.22 - Returned license for			
11.01.22 - Meeting with Agent to discuss terms 12.01.22 - Email from agent with comparable evidence schedule 14.01.22 - Email from agent with amended Lynch's terms 17.01.22 - Email issuing amended terms 18.01.22 - Meeting with landowner and agent to discuss terms and land use 27.01.22 - Telephone call with agent to discuss terms 27.01.22 - Email to agent with updated terms 28.01.22 - Email to agent with updated terms 28.01.22 - Email from agent regarding solicitors fees 01.02.22 - Email from agent regarding solicitors fee quote 04.02.22 - Email from agent confirming heads of terms are agreed and response to confirm legal instruction 01.03.22 - Email regarding legal instruction and costs. 09.03.22 - Email regarding legal instruction and costs. 09.03.22 - Email to notify of proposed walkover 12.05.22 - Email to arrange access for GI surveys 04.08.22 - Tell call with landowner regarding access rights and land sale 10.08.22 - Email to agent regarding GI surveys. 18.08.22 - Phone call with agent regarding GI surveys. 18.08.22 - Email to agent regarding GI surveys. 25.02.21 - Letter - Request to enter, survey access license 21.05.22 - Returned license for		l	
discuss terms 12.01.22 - Email from agent with comparable evidence schedule 14.01.22 - Email from agent with amended Lynch's terms 17.01.22 - Email issuing amended terms 18.01.22 - Meeting with landowner and agent to discuss terms and land use 27.01.22 - Telephone call with agent to discuss terms 27.01.22 - Email to agent with updated terms 28.01.22 - Email from agent regarding solicitors fees 01.02.22 - Email from agent regarding solicitor fee quote 04.02.22 - Email from agent confirming heads of terms are agreed and response to confirm legal instruction 01.03.22 - Email regarding legal instruction and costs. 09.03.22 - Email from agent requesting update on solicitors instruction 19.04.22 - Email to notify of proposed walkover 12.05.22 - Email to arrange access for GI surveys 04.08.22 - Tell call with landowner regarding access rights and land sale 10.08.22 - Email to agent regarding GI surveys. 18.08.22 - Phone call with agent regarding GI surveys. 18.08.22 - Email to agent regarding GI surveys.		response from FG	
12.01.22 - Email from agent with comparable evidence schedule 14.01.22 - Email from agent with amended Lynch's terms 17.01.22 - Email issuing amended terms 18.01.22 - Meeting with landowner and agent to discuss terms and land use 27.01.22 - Telephone call with agent to discuss terms 27.01.22 - Email to agent with updated terms 28.01.22 - Email from agent regarding solicitors fees 01.02.22 - Email from agent regarding solicitor fee quote 04.02.22 - Email from agent confirming heads of terms are agreed and response to confirm legal instruction 01.03.22 - Email granding legal instruction and costs. 09.03.22 - Email from agent requesting update on solicitors instruction 19.04.22 - Email to notify of proposed walkover 12.05.22 - Email to notify of proposed walkover 12.05.22 - Email to agent regarding access rights and land sale 10.08.22 - Email to agent regarding GI surveys. 18.08.22 - Phone call with agent regarding GI surveys. 18.08.22 - Phone call with agent regarding GI surveys. 18.08.22 - Email to agent regarding GI surveys.		11.01.22 - Meeting with Agent to	
comparable evidence schedule 14.01.22 - Email from agent with amended Lynch's terms 17.01.22 - Email issuing amended terms 18.01.22 - Meeting with landowner and agent to discuss terms and land use 27.01.22 - Telephone call with agent to discuss terms 27.01.22 - Email to agent with updated terms 28.01.22 - Email from agent regarding solicitors fees 01.02.22 - Email from agent regarding solicitor fee quote 04.02.22 - Email from agent confirming heads of terms are agreed and response to confirm legal instruction 01.03.22 - Email from agent requesting update on solicitors instruction and costs. 09.03.22 - Email from agent requesting update on solicitors instruction 19.04.22 - Email to notify of proposed walkover 12.05.22 - Email to arrange access for GI surveys 04.08.22 - Tell call with landowner regarding access rights and land sale 10.08.22 - Email to agent regarding GI surveys. 18.08.22 - Phone call with agent regarding GI surveys. 18.08.22 - Email to agent regarding GI surveys.			
14.01.22 - Email from agent with amended Lynch's terms 17.01.22 - Email issuing amended terms 18.01.22 - Meeting with landowner and agent to discuss terms and land use 27.01.22 - Telephone call with agent to discuss terms 27.01.22 - Email to agent with updated terms 28.01.22 - Email from agent regarding solicitors fees 01.02.22 - Email from agent confirming heads of terms are agreed and response to confirm legal instruction 01.03.22 - Email graparding legal instruction and costs. 09.03.22 - Email from agent requesting update on solicitors instruction 19.04.22 - Email to notify of proposed walkover 12.05.22 - Email to notify of proposed walkover 12.05.22 - Email to agent regarding access rights and land sale 10.08.22 - Tell call with landowner regarding access rights and land sale 10.08.22 - Email to agent regarding GI surveys. 18.08.22 - Phone call with agent regarding GI surveys. 18.08.22 - Email to agent regarding GI surveys. 18.08.22 - Email to agent regarding GI surveys. 25.02.21 - Letter - Request to enter, survey access license 21.05.22 - Returned license for		12.01.22 - Email from agent with	
amended Lynch's terms 17.01.22 - Email issuing amended terms 18.01.22 - Meeting with landowner and agent to discuss terms and land use 27.01.22 - Telephone call with agent to discuss terms 27.01.22 - Email to agent with updated terms 28.01.22 - Email from agent regarding solicitors fees 01.02.22 - Email from agent regarding solicitors fees 01.02.22 - Email from agent confirming heads of terms are agreed and response to confirm legal instruction 01.03.22 - Email regarding legal instruction and costs. 09.03.22 - Email from agent requesting update on solicitors instruction 19.04.22 - Email to notify of proposed walkover 12.05.22 - Email to agent regarding access for GI surveys 04.08.22 - Tell call with landowner regarding access rights and land sale 10.08.22 - Email to agent regarding GI surveys. 18.08.22 - Email to agent regarding GI surveys. 18.08.21 - Letter - Request to enter, survey access license 20.05.22 - Returned license for		· ·	
17.01.22 - Email issuing amended terms 18.01.22 - Meeting with landowner and agent to discuss terms and land use 27.01.22 - Telephone call with agent to discuss terms 27.01.22 - Email to agent with updated terms 28.01.22 - Email from agent regarding solicitors fees 01.02.22 - Email from agent regarding solicitor fee quote 04.02.22 - Email from agent confirming heads of terms are agreed and response to confirm legal instruction 01.03.22 - Email regarding legal instruction and costs. 09.03.22 - Email regarding legal instruction and costs. 09.03.22 - Email from agent requesting update on solicitors instruction 19.04.22 - Email to notify of proposed walkover 12.05.22 - Email to agent regarding access for GI surveys 04.08.22 - Tell call with landowner regarding access rights and land sale 10.08.22 - Email to agent regarding GI surveys. 18.08.22 - Phone call with agent regarding GI surveys. 18.08.22 - Email to agent regarding GI surveys.		_	
terms 18.01.22 - Meeting with landowner and agent to discuss terms and land use 27.01.22 - Telephone call with agent to discuss terms and land use 27.01.22 - Email to agent with updated terms 28.01.22 - Email from agent regarding solicitors fees 01.02.22 - Email from agent regarding solicitor fee quote 04.02.22 - Email from agent confirming heads of terms are agreed and response to confirm legal instruction 01.03.22 - Email regarding legal instruction and costs. 09.03.22 - Email from agent requesting update on solicitors instruction 19.04.22 - Email to notify of proposed walkover 12.05.22 - Email to notify of proposed walkover 12.05.22 - Email to agent regarding access for GI surveys. 40.08.22 - Email to agent regarding GI surveys. 18.08.22 - Email to agent regarding GI surveys. 25.02.21 - Letter - Request to enter, survey access license 21.05.22 - Returned license for		1	
18.01.22 - Meeting with landowner and agent to discuss terms and land use 27.01.22 - Telephone call with agent to discuss terms 27.01.22 - Email to agent with updated terms 28.01.22 - Email from agent regarding solicitors fees 01.02.22 - Email from agent regarding solicitors fees 01.02.22 - Email from agent regarding solicitors fee quote 04.02.22 - Email from agent confirm legal instruction 01.03.22 - Email regarding legal instruction 01.03.22 - Email regarding legal instruction and costs. 09.03.22 - Email from agent requesting update on solicitors instruction 19.04.22 - Email to notify of proposed walkover 12.05.22 - Email to arrange access for GI surveys 04.08.22 - Tell call with landowner regarding access rights and land sale 10.08.22 - Email to agent regarding GI surveys. 18.08.22 - Phone call with agent regarding GI surveys. 18.08.22 - Email to agent regarding GI surveys. 18.0		_	
and agent to discuss terms and land use 27.01.22 - Telephone call with agent to discuss terms 27.01.22 - Email to agent with updated terms 28.01.22 - Email from agent regarding solicitors fees 01.02.22 - Email from agent regarding solicitor fee quote 04.02.22 - Email from agent confirm legal instruction 01.03.22 - Email from agent regared and response to confirm legal instruction 01.03.22 - Email from agent requesting update on solicitors instruction 19.04.22 - Email from agent requesting update on solicitors instruction 19.04.22 - Email to notify of proposed walkover 12.05.22 - Email to arrange access for GI surveys 04.08.22 - Tell call with landowner regarding access rights and land sale 10.08.22 - Email to agent regarding GI surveys. 18.08.22 - Phone call with agent regarding GI surveys. 18.08.22 - Email to agent regarding GI surve			
land use 27.01.22 - Telephone call with agent to discuss terms 27.01.22 - Email to agent with updated terms 28.01.22 - Email from agent regarding solicitors fees 01.02.22 - Email from agent regarding solicitor fee quote 04.02.22 - Email from agent confirming heads of terms are agreed and response to confirm legal instruction 01.03.22 - Email regarding legal instruction 01.03.22 - Email regarding legal instruction and costs. 09.03.22 - Email from agent requesting update on solicitors instruction 19.04.22 - Email to notify of proposed walkover 12.05.22 - Email to agent regarding access for GI surveys 04.08.22 - Tell call with landowner regarding access rights and land sale 10.08.22 - Email to agent regarding GI surveys. 18.08.22 - Phone call with agent regarding GI surveys. 18.08.22 - Email to agent regarding GI surveys. 18.08.22 - Email to agent regarding GI surveys. 18.08.22 - Email to agent regarding GI surveys. 25.02.21 - Letter - Request to enter, survey access license 21.05.22 - Returned license for		_	
27.01.22 - Telephone call with agent to discuss terms 27.01.22 - Email to agent with updated terms 28.01.22 - Email from agent regarding solicitors fees 01.02.22 - Email from agent regarding solicitors fees 01.02.22 - Email from agent regarding solicitor fee quote 04.02.22 - Email from agent confirming heads of terms are agreed and response to confirm legal instruction 01.03.22 - Email regarding legal instruction and costs. 09.03.22 - Email from agent requesting update on solicitors instruction 19.04.22 - Email to notify of proposed walkover 12.05.22 - Email to arrange access for GI surveys 04.08.22 - Tell call with landowner regarding access rights and land sale 10.08.22 - Email to agent regarding GI surveys. 18.08.22 - Phone call with agent regarding GI surveys. Susan Alison Ismay Callipot Farm Evesham Road Broadway Charles Daniell - CP Daniells		5	
agent to discuss terms 27.01.22 - Email to agent with updated terms 28.01.22 - Email from agent regarding solicitors fees 01.02.22 - Email from agent regarding solicitors fees 01.02.22 - Email from agent regarding solicitor fee quote 04.02.22 - Email from agent confirming heads of terms are agreed and response to confirm legal instruction 01.03.22 - Email regarding legal instruction and costs. 09.03.22 - Email from agent requesting update on solicitors instruction 19.04.22 - Email to notify of proposed walkover 12.05.22 - Email to arrange access for GI surveys 04.08.22 - Tell call with landowner regarding access rights and land sale 10.08.22 - Email to agent regarding GI surveys. 18.08.22 - Phone call with agent regarding GI surveys. 18.08.22 - Email to agent regarding GI surveys. Susan Alison Ismay Alison Gallipot Farm Evesham Road Broadway Charles Daniell - CP Daniells			
27.01.22 - Email to agent with updated terms 28.01.22 - Email from agent regarding solicitors fees 01.02.22 - Email from agent regarding solicitor fee quote 04.02.22 - Email from agent confirming heads of terms are agreed and response to confirm legal instruction 01.03.22 - Email regarding legal instruction and costs. 09.03.22 - Email from agent requesting update on solicitors instruction 19.04.22 - Email to notify of proposed walkover 12.05.22 - Email to arrange access for GI surveys 04.08.22 - Tell call with landowner regarding access rights and land sale 10.08.22 - Email to agent regarding GI surveys. 18.08.22 - Phone call with agent regarding GI surveys. 18.08.22 - Email to agent regarding GI surveys. Susan Alison Ismay Gallipot Farm Evesham Road Broadway 25.02.21 - Letter - Request to enter, survey access license 21.05.22 - Returned license for		-	
updated terms 28.01.22 - Email from agent regarding solicitors fees 01.02.22 - Email from agent regarding solicitor fee quote 04.02.22 - Email from agent confirming heads of terms are agreed and response to confirm legal instruction 01.03.22 - Email regarding legal instruction and costs. 09.03.22 - Email regarding legal instruction and costs. 09.03.22 - Email from agent requesting update on solicitors instruction 19.04.22 - Email to notify of proposed walkover 12.05.22 - Email to arrange access for GI surveys 04.08.22 - Tell call with landowner regarding access rights and land sale 10.08.22 - Email to agent regarding GI surveys. 18.08.22 - Phone call with agent regarding GI surveys. 18.08.22 - Email to agent regarding GI surveys. 18.08.22 - Email to agent regarding GI surveys. 25.02.21 - Letter - Request to enter, survey access license 21.05.22 - Returned license for		<u> </u>	
28.01.22 - Email from agent regarding solicitors fees 01.02.22 - Email from agent regarding solicitor fee quote 04.02.22 - Email from agent confirming heads of terms are agreed and response to confirm legal instruction 01.03.22 - Email regarding legal instruction and costs. 09.03.22 - Email from agent requesting update on solicitors instruction 19.04.22 - Email to notify of proposed walkover 12.05.22 - Email to arrange access for GI surveys 04.08.22 - Tell call with landowner regarding access rights and land sale 10.08.22 - Email to agent regarding GI surveys. 18.08.22 - Phone call with agent regarding GI surveys. Susan Alison Ismay Gallipot Farm Evesham Road Broadway Gallipot Farm Evesham Road Broadway CP Daniells		_	
regarding solicitors fees 01.02.22 - Email from agent regarding solicitor fee quote 04.02.22 - Email from agent confirming heads of terms are agreed and response to confirm legal instruction 01.03.22 - Email rom agent requesting update on solicitors instruction 19.04.22 - Email from agent requesting update on solicitors instruction 19.04.22 - Email to notify of proposed walkover 12.05.22 - Email to arrange access for GI surveys 04.08.22 - Tell call with landowner regarding access rights and land sale 10.08.22 - Email to agent regarding GI surveys. 18.08.22 - Phone call with agent regarding GI surveys. 18.08.22 - Email to agent regarding GI surveys. Charles Daniell - CP Daniells			
01.02.22 - Email from agent regarding solicitor fee quote 04.02.22 - Email from agent confirming heads of terms are agreed and response to confirm legal instruction 01.03.22 - Email regarding legal instruction and costs. 09.03.22 - Email from agent requesting update on solicitors instruction 19.04.22 - Email to notify of proposed walkover 12.05.22 - Email to arrange access for GI surveys 04.08.22 - Tell call with landowner regarding access rights and land sale 10.08.22 - Email to agent regarding GI surveys. 18.08.22 - Email to agent regarding GI survey		_	
regarding solicitor fee quote 04.02.22 - Email from agent confirming heads of terms are agreed and response to confirm legal instruction 01.03.22 - Email regarding legal instruction and costs. 09.03.22 - Email from agent requesting update on solicitors instruction 19.04.22 - Email to notify of proposed walkover 12.05.22 - Email to arrange access for GI surveys 04.08.22 - Tell call with landowner regarding access rights and land sale 10.08.22 - Email to agent regarding GI surveys. 18.08.22 - Phone call with agent regarding GI surveys. 18.08.22 - Email to agent regarding GI surveys. Susan Alison Ismay Gallipot Farm Evesham Road Broadway Z5.02.21 - Letter - Request to enter, survey access license 21.05.22 - Returned license for			
Od.02.22 - Email from agent confirming heads of terms are agreed and response to confirm legal instruction 01.03.22 - Email regarding legal instruction and costs. O9.03.22 - Email from agent requesting update on solicitors instruction 19.04.22 - Email to notify of proposed walkover 12.05.22 - Email to arrange access for GI surveys 04.08.22 - Tell call with landowner regarding access rights and land sale 10.08.22 - Email to agent regarding GI surveys. 18.08.22 - Phone call with agent regarding GI surveys. 18.08.22 - Email to agent regarding GI surveys.		<u> </u>	
confirming heads of terms are agreed and response to confirm legal instruction 01.03.22 - Email regarding legal instruction and costs. 09.03.22 - Email from agent requesting update on solicitors instruction 19.04.22 - Email to notify of proposed walkover 12.05.22 - Email to arrange access for GI surveys 04.08.22 - Tell call with landowner regarding access rights and land sale 10.08.22 - Email to agent regarding GI surveys. 18.08.22 - Phone call with agent regarding GI surveys. 18.08.22 - Email to agent re			
agreed and response to confirm legal instruction 01.03.22 - Email regarding legal instruction and costs. 09.03.22 - Email from agent requesting update on solicitors instruction 19.04.22 - Email to notify of proposed walkover 12.05.22 - Email to arrange access for GI surveys 04.08.22 - Tell call with landowner regarding access rights and land sale 10.08.22 - Email to agent regarding GI surveys. 18.08.22 - Phone call with agent regarding GI surveys. 18.08.22 - Email to agent regarding GI surveys. Susan Alison Ismay Gallipot Farm Evesham Road Broadway 25.02.21 - Letter - Request to enter, survey access license 21.05.22 - Returned license for		_	
legal instruction 01.03.22 - Email regarding legal instruction and costs. 09.03.22 - Email from agent requesting update on solicitors instruction 19.04.22 - Email to notify of proposed walkover 12.05.22 - Email to arrange access for GI surveys 04.08.22 - Tell call with landowner regarding access rights and land sale 10.08.22 - Email to agent regarding GI surveys. 18.08.22 - Phone call with agent regarding GI surveys. 18.08.22 - Email to agent regarding GI surveys. 18.08.22 - Email to agent regarding GI surveys. Susan Alison Ismay Gallipot Farm Evesham Road Broadway Z5.02.21 - Letter - Request to enter, survey access license 21.05.22 - Returned license for		l =	
01.03.22 - Email regarding legal instruction and costs. 09.03.22 - Email from agent requesting update on solicitors instruction 19.04.22 - Email to notify of proposed walkover 12.05.22 - Email to arrange access for GI surveys 04.08.22 - Tell call with landowner regarding access rights and land sale 10.08.22 - Email to agent regarding GI surveys. 18.08.22 - Phone call with agent regarding GI surveys. 18.08.22 - Email to agent regarding GI surveys. 18.08.22 - Email to agent regarding GI surveys. Susan Alison Ismay Gallipot Farm Evesham Road Broadway 25.02.21 - Letter - Request to enter, survey access license 21.05.22 - Returned license for			
instruction and costs. 09.03.22 - Email from agent requesting update on solicitors instruction 19.04.22 - Email to notify of proposed walkover 12.05.22 - Email to arrange access for GI surveys 04.08.22 - Tell call with landowner regarding access rights and land sale 10.08.22 - Email to agent regarding GI surveys. 18.08.22 - Phone call with agent regarding GI surveys. 18.08.22 - Email to agent regarding GI surveys. 18.08.22 - Email to agent regarding GI surveys. Susan Alison Ismay Gallipot Farm Evesham Road Broadway 25.02.21 - Letter - Request to enter, survey access license 21.05.22 - Returned license for			
O9.03.22 - Email from agent requesting update on solicitors instruction 19.04.22 - Email to notify of proposed walkover 12.05.22 - Email to arrange access for GI surveys 04.08.22 - Tell call with landowner regarding access rights and land sale 10.08.22 - Email to agent regarding GI surveys. 18.08.22 - Phone call with agent regarding GI surveys. 18.08.22 - Email to agent regarding GI surveys. 18.08.22 - Email to agent regarding GI surveys. Susan Alison Ismay Gallipot Farm Evesham Road Broadway Z5.02.21 - Letter - Request to enter, survey access license 21.05.22 - Returned license for			
requesting update on solicitors instruction 19.04.22 - Email to notify of proposed walkover 12.05.22 - Email to arrange access for GI surveys 04.08.22 - Tell call with landowner regarding access rights and land sale 10.08.22 - Email to agent regarding GI surveys. 18.08.22 - Phone call with agent regarding GI surveys. 18.08.22 - Email to agent regarding GI surveys. 18.08.22 - Email to agent regarding GI surveys. Susan Alison Ismay Gallipot Farm Evesham Road Broadway Charles Daniell - CP Daniells			
instruction 19.04.22 - Email to notify of proposed walkover 12.05.22 - Email to arrange access for GI surveys 04.08.22 - Tell call with landowner regarding access rights and land sale 10.08.22 - Email to agent regarding GI surveys. 18.08.22 - Phone call with agent regarding GI surveys. 18.08.22 - Email to agent regarding GI surveys. Susan Alison Ismay Gallipot Farm Evesham Road Broadway Charles Daniell - CP Daniells			
19.04.22 - Email to notify of proposed walkover 12.05.22 - Email to arrange access for GI surveys 04.08.22 - Tell call with landowner regarding access rights and land sale 10.08.22 - Email to agent regarding GI surveys. 18.08.22 - Phone call with agent regarding GI surveys. 18.08.22 - Email to agent regarding GI surveys. 18.08.22 - Email to agent regarding GI surveys. Susan Alison Ismay Gallipot Farm Evesham Road Broadway Charles Daniell - CP Daniells		l :	
proposed walkover 12.05.22 - Email to arrange access for GI surveys 04.08.22 - Tell call with landowner regarding access rights and land sale 10.08.22 - Email to agent regarding GI surveys. 18.08.22 - Phone call with agent regarding GI surveys. 18.08.22 - Email to agent regarding GI surveys. 18.08.22 - Email to agent regarding GI surveys. 25.02.21 - Letter - Request to enter, survey access license 21.05.22 - Returned license for			
12.05.22 - Email to arrange access for GI surveys 04.08.22 - Tell call with landowner regarding access rights and land sale 10.08.22 - Email to agent regarding GI surveys. 18.08.22 - Phone call with agent regarding GI surveys. 18.08.22 - Email to agent regarding GI surveys. 18.08.22 - Email to agent regarding GI surveys. Susan Alison Ismay Gallipot Farm Evesham Road Broadway 25.02.21 - Letter - Request to enter, survey access license 21.05.22 - Returned license for		,	
for GI surveys 04.08.22 - Tell call with landowner regarding access rights and land sale 10.08.22 - Email to agent regarding GI surveys. 18.08.22 - Phone call with agent regarding GI surveys. 18.08.22 - Email to agent regarding GI surveys. Susan Alison Ismay Gallipot Farm Evesham Road Broadway Grading GI surveys 25.02.21 - Letter - Request to enter, survey access license 21.05.22 - Returned license for			
O4.08.22 - Tell call with landowner regarding access rights and land sale 10.08.22 - Email to agent regarding GI surveys. 18.08.22 - Phone call with agent regarding GI surveys. 18.08.22 - Email to agent regarding GI surveys. Susan Alison Ismay Gallipot Farm Evesham Road Broadway Charles Daniell - CP Daniells			
Susan Alison Ismay Sale 10.08.22 - Email to agent regarding GI surveys. 18.08.22 - Phone call with agent regarding GI surveys. 18.08.22 - Email to agent regarding GI surveys. 25.02.21 - Letter - Request to enter, survey access license 21.05.22 - Returned license for		1	
Susan Alison Ismay 10.08.22 - Email to agent regarding GI surveys. 18.08.22 - Phone call with agent regarding GI surveys. 18.08.22 - Email to agent regarding GI surveys. 25.02.21 - Letter - Request to enter, survey access license 21.05.22 - Returned license for Properties of the content of the conte		regarding access rights and land	
regarding GI surveys. 18.08.22 - Phone call with agent regarding GI surveys. 18.08.22 - Email to agent regarding GI surveys. Susan Alison Ismay Gallipot Farm Evesham Road Broadway From Gillipot Farm Evesham Road Broadway Gallipot Farm Evesham Road Broadway Charles Daniell - CP Daniells		sale	
Susan Alison Ismay Susan Alison Ismay Susan Alison Ismay Susan Broadway Susan		10.08.22 - Email to agent	
regarding GI surveys. 18.08.22 - Email to agent regarding GI surveys. Susan Alison Ismay Gallipot Farm Evesham Road Broadway From Event Property of the content of the		regarding GI surveys.	
Susan Alison Ismay Alison Alison Broadway Ismay Ismay Alison Ismay		18.08.22 - Phone call with agent	
regarding GI surveys. Susan Alison Ismay Gallipot Farm Evesham Road Broadway Foadway Foad		regarding GI surveys.	
Susan Alison Ismay Gallipot Farm Evesham Road Broadway Gallipot Farm Evesham Road Broadway 25.02.21 - Letter - Request to enter, survey access license 21.05.22 - Returned license for]	
Susan Alison Evesham Road Broadway Gallipot Farm enter, survey access license 21.05.22 - Returned license for		regarding GI surveys.	
Susan Alison Evesham Road Broadway Gallipot Farm enter, survey access license 21.05.22 - Returned license for	Callinate Farms	25.02.21 - Letter - Request to	Charles Devis
Ismay 21.05.22 - Returned license for	i Silsan - Alison i -	enter, survey access license	
	l Ismav	21.05.22 - Returned license for	- Cr Daillells
surveys	Dioadway	surveys	

Robert James Worcestersh	' '	
Ismay WR12 7HU	project and confirming lands rights	
	will be required	
	15.10.21 - Telephone call in	
	advance of terms being issued	
	22.10.21 - Letter / Email /	
	Telephone call - Issue of heads of	
	terms for voluntary agreement	
	02.11.22 - Telephone call	
	regarding terms	
	25.11.22 - Telephone call	
	negotiating terms	
	29.11.21 - Email - agents feedback	
	on proposed terms	
	15.12.21 - Email - FG issued	
	response on the points raised	
	22.12.21 - Email sent to agent with	
	code of practice and deed of grant	
	06.01.22 - Email - feedback on	
	code of practice from agent	
	11.01.212- Email - Further	
	negotiation of terms sent by FG.	
	18.01.22 - Email - Further points	
	raised by the agent.	
	24.01.22 - Email / Telephone call -	
	ongoing negotiations sent by FG	
	26.01.22 - Email / Telephone call -	
	FG clarifying CPO point raised by	
	agent.	
	28.01.22 - Email - clarification on	
	outstanding points from agent 31.01.22 - Email - FG issue revised	
	markup HoT's to reflect changes	
	agreed.	
	02.02.22 - Email to agent	
	confirming status of signed terms.	
	10.02.22 - Email further	
	correspondence to confirm status	
	of signed terms	
	11.02.22 - Telephone call	
	discussing terms	
	16.02.22 - Telephone call	
	discussing terms	
	17.02.22 - Telephone call	
	discussing terms	
	18.02.22 - Email - signed	
	agreements received	
	14.03.22 - Email informing agent of	
	required survey access	
	12.05.22 - Email to arrange access	
	for GI surveys	
	23.05.22 - Email to discuss GI	
	surveys	
	08.06.22 - Telephone call	
	regarding progress with solicitors	

		28.06.22 - Email to discuss GI surveys 06.07.22 - Record of condition with landowner. 14.07.22 - Email to agent regarding GI surveys. 01.08.22 - Email to agent regarding GI surveys. 08.06.22 - Telephone call regarding progress with solicitors 10.08.22 - Email to agent regarding GI surveys. 11.08.22 - Telephone call requesting access for post works RoC 26.08.22 - Email to agent regarding GI surveys. 28.09.22 - Email to agent regarding GI surveys.	
Barry David Westby The Personal Representative of David Richard Westby (Deceased)	Gallipot House Evesham Road Broadway WR12 7HU	25.02.21 - Letter - Request to enter, survey access license 04.08.21 - Letter updating on project and confirming lands rights will be required 15.10.21 - Telephone call in advance of terms being issued 22.10.21 - Letter / Email / Telephone call - Issue of heads of terms for voluntary agreement 02.11.22 - Telephone call regarding terms 25.11.22 - Telephone call negotiating terms 29.11.21 - Email - agents feedback on proposed terms 15.12.21 - Email - FG issued response on the points raised 22.12.21 - Email sent to agent with code of practice and deed of grant 06.01.22 - Email - feedback on code of practice from agent 11.01.212- Email - Further negotiation of terms sent by FG. 18.01.22 - Email - Further points raised by the agent. 24.01.22 - Email / Telephone callongoing negotiations sent by FG 26.01.22 - Email / Telephone call-FG clarifying CPO point raised by agent.	Charles Daniell - CP Daniells

		28.01.22 - Email - clarification on outstanding points from agent 31.01.22 - Email - FG issue revised	
		markup HoT's to reflect changes agreed. 02.02.22 - Email to agent	
		confirming status of signed terms. 10.02.22 - Email further	
		correspondence to confirm status of signed terms 11.02.22 - Telephone call	
		discussing terms 16.02.22 - Telephone call discussing terms	
		17.02.22 - Telephone call discussing terms	
		18.02.22 - Email to agent seeking confirmation of status of terms 22.02.22 - Email - signed terms	
		received 12.05.22 - Email to arrange access	
		for GI surveys 24.05.22 - Email to discuss GI surveys	
		31.05.22 - Email to discuss GI surveys 08.06.22 - Telephone call	
		regarding progress with solicitors 28.06.2022 - Email to discuss GI	
		surveys 10.08.22 - Email to agent regarding GI surveys.	
		11.08.22 - Telephone call requesting access for post works RoC	
		26.08.22 - Email to agent regarding GI surveys.	
		28.09.22 - Email to agent regarding GI surveys.	
		25.02.21 - Letter - Request to enter, survey access license 04.08.21 - Letter updating on project and confirming lands rights	
Benjamin Peter Days & Helen Ann Days	White Lodge Farm Evesham Road Broadway Worcestershire WR12 7HU	will be required 15.10.21 - Telephone call in advance of terms being issued 22.10.21 - Letter / Email Telephone call - Issue of heads of terms for	Charles Daniell - CP Daniells
		voluntary agreement 02.11.22 - Telephone call regarding terms 25.11.22 - Telephone call	
		negotiating terms 29.11.21 - Email - agents feedback	

on proposed terms 15.12.21 - Email - FG issued
response on the points raised
17.12.21 - Email - Issue of lease
heads of terms
22.12.21 - Email sent to agent with
code of practice and deed of grant
06.01.22 - feedback on code of
practice and response on lease
terms and issued on the farm.
11.01.212- Email - Further
negotiation of terms sent by FG. 18.01.22 - Email - Further points
raised by the agent.
24.01.22 - Email / Telephone call -
ongoing negotiations sent by FG
26.01.22 - Email / Telephone Call -
FG clarifying CPO point raised by
agent.
27.01.22 - Email - Marked up lease
HoT's issued back to agent
28.01.22 - Email - clarification on
outstanding points from agent
31.01.22 - Email - FG issue revised
markup HoT's to reflect changes
agreed. 02.02.22 - Email to agent
confirming status of signed terms.
10.02.22 - Email further
correspondence to confirm status
of signed terms
11.02.22 - Email - agent raised
BPD and barn proximity
11.02.22 - Telephone call
discussing terms
16.02.22 - Telephone call
discussing terms
17.02.22 - Telephone call
discussing terms
15.02.22 - Email - agent raised additional points
16.02.22 - Email - FG provide
response on points raised
18.02.22 - Email - arranging
meeting for Japanese knotweed
24.02.22 - Email from agent
regarding knotweed
25.02.22 - Email to agent
regarding Knotweed
07.03.22 - Email and telephone call
regarding letter to be sent to
landowner
14.03.22 - Email informing agent of
required survey access 16.03.22 - Email confirming basis
TO US ZZ - LODAN CONDERNING DASIS I

of payment calculation
22.03.22 - Telephone call
regarding terms
28.03.22 - Telephone call to update
on progress
07.04.22 - Email to agent with
updated terms
07.04.22 - Telephone call
regarding terms
07.04.22 - Email from agent
regarding the terms amended
14.04.22 - Email with further
amendment to terms
26.04.22 - Email to and from agent
arranging meeting
27.04.22 - Email regarding
meeting dates
28.04.22 - Email regarding
meeting content
03.05.22 - Meeting to discuss
knotweed, BPD
09.05.22 - Email to follow up on
·
Knotweed and Barn proximity
16.05.22 - Email regarding follow
up letter to landowner and
response from agent
23.05.22 - Email from agent to
confirm agreements are largely
agreed save for a couple of final
points and email regarding letter
issued from NG to landowner
directly
27.06.22 - email from agent
confirming landowner is satisfied
with the agreements
27.06.22 - Email to agent
confirming receipt
28.06.22 - Email to agent
regarding GI surveys.
06.07.22 - Record of condition with
landowner.
14.07.22 - Email to agent
regarding GI surveys.
01.08.22 - Email to agent
regarding GI surveys.
10.08.22 - Email to agent
regarding GI surveys.
11.08.22 - Telephone call
requesting access for post work
RoC
12.08.22 - Met with B P Days for
•
the post work RoC
26.08.22 - Email to agent
regarding GI surveys.
28.09.22 - Email to agent

		regarding GI surveys.	
		05.10.22 - Email to agent	
		regarding GI surveys.	
		l logaranig of sarveys.	
		25.02.21 - Letter - Request to	
		enter, survey access license	
		13.03.21 - Returned license for	
		surveys	
		04.08.21 - Letter updating on project and confirming lands rights	
		will be required	
		09.09.21 - Telephone call	
		regarding survey access and	
		update on scheme	
		22.10.21 - Letter issuing heads of	
		terms for voluntary agreement	
		27.10.21 - Email from agent	
		confirming instruction	
		01.11.21 - Email issuing copy of	
		terms	
		05.11.21 - Email from agent	
		providing initial comments on	
	Olderell Fermi	heads of terms	
	Oldwell Farm Murcot Road	11.11.21 - Email confirming instruction from all parties	
Judith Alwyn	Childswickham	15.11.21 - Email additional	Josh Balsdon -
Hustler / Beryl	Broadway	comments received from agent on	Carver Knowles
Warren	Worcestershire	proposed terms	Carrer ranovines
	WR12 7HR	29.11.21 - Email with comments on	
		proposed terms	
		22.11.21 - Email from agent	
		requesting extension to incentive	
		period	
		01.12.21 - Email with 'appendix 1'	
		from agent proposed to be annexed	
		to the agreement 02.12.21 - Telephone call	
		02.12.21 - Telephone call discussing proposed terms	
		03.12.21 - Email with agent	
		confirming extension of the	
		incentive period	
		03.12.21 - Letter from agent	
		raising concerns with the project	
		08.12.21 - Email from agent with	
		additional comments on heads of	
		terms and comparable evidence for	
		land sales	
		09.12.21 - Telephone call with	
		agent discussing proposed terms	

15.12.21 - Telephone call with
agent discussing proposed terms
17.12.21 - Email response with
further marked up heads of terms
and response on comparable
evidence provided
17.12.21 - Email from agent
clarifying evidence provided
19.01.22 - Email from agent with
additional comments on heads of
terms

22.12.21 - Email sent to agent with
code of practice and deed of grant
26.01.22 - Email providing
additional plan and comments on
term queries
05.01.22 - Email from Agent
clarifying if document have been
issued directly to landowners and
response from FG
11.01.22 - Meeting with Agent to
discuss terms
12.01.22 - Email from agent with
comparable evidence schedule
28.01.22 - Email from agent
regarding solicitors fees
31.01.22 - Email from agent with
signed heads of terms
09.03.22 - Email from agent
requesting update on solicitors
instruction
19.04.22 - Email to notify of
proposed walkover
12.05.22 - Email regarding GI
surveys
28.06.22 - Email regarding GI
surveys
11.07.22 - Email to agent
regarding GI surveys.
22.07.22 - Email to agent
regarding GI surveys.
5
regarding GI surveys.
10.08.22 - Email to agent
regarding GI surveys.
18.08.22 - Phone call with agent
regarding GI surveys.
18.08.22 - Email regarding GI
surveys.
12.09.22 - Email to agent
regarding claim.
12.09.22 - Email to agent
regarding voluntary agreement.

25.02.21 - Letter - Request to enter, survey access license 25.03.21 - Email to confirming instruction 26.03.21 - Email from agent requesting copy of survey access license. 29.03.21 - Email from agent confirming tenancy information 04.08.21 - Letter updating on project and confirming lands rights will be required 22.10.21 - letter - issue of heads of
25.03.21 - Email to confirming instruction 26.03.21 - Email from agent requesting copy of survey access license. 29.03.21 - Email from agent confirming tenancy information 04.08.21 - Letter updating on project and confirming lands rights will be required
instruction 26.03.21 - Email from agent requesting copy of survey access license. 29.03.21 - Email from agent confirming tenancy information 04.08.21 - Letter updating on project and confirming lands rights will be required
26.03.21 - Email from agent requesting copy of survey access license. 29.03.21 - Email from agent confirming tenancy information 04.08.21 - Letter updating on project and confirming lands rights will be required
requesting copy of survey access license. 29.03.21 - Email from agent confirming tenancy information 04.08.21 - Letter updating on project and confirming lands rights will be required
license. 29.03.21 - Email from agent confirming tenancy information 04.08.21 - Letter updating on project and confirming lands rights will be required
29.03.21 - Email from agent confirming tenancy information 04.08.21 - Letter updating on project and confirming lands rights will be required
confirming tenancy information 04.08.21 - Letter updating on project and confirming lands rights will be required
04.08.21 - Letter updating on project and confirming lands rights will be required
project and confirming lands rights will be required
will be required
22.10.21 - letter - issue of heads of
heads of terms
15.11.21 - Email additional
comments received from agent on
proposed terms
22.11.21 - Email from agent
requesting extension to incentive
period
01.12.21 - Email with 'appendix 1'
from agent proposed to be annexed
to the agreement 02.12.21 - Telephone call
02.12.21 - Telephone call discussing proposed terms
Lower Murcot Farm Object to the control of the cont
Michael James Childswickham confirming extension of the Josh Balsdon
Phelos Broadway incentive period Carver Knowles
Worcestershire 03 12 21 - Letter from agent
WR12 7HS raising concerns with the project
08.12.21 - Email from agent with
additional comments on heads of
terms and comparable evidence for
land sales
09.12.21 - Telephone call with
agent discussing proposed terms
15.12.21 - Telephone call with
agent discussing proposed terms
17.12.21 - Email response with
further marked up heads of terms
and response on comparable
evidence provided 17.12.21 - Email from agent
17.12.21 - Email from agent clarifying evidence provided
22.12.21 - Email sent to agent with
code of practice and deed of grant
05.01.22 - Email from Agent
clarifying if document have been
issued directly to landowners and
response from FG
11.01.22 - Meeting with Agent to
discuss terms
12.01.22 - Email from agent with
comparable evidence schedule
17.01.22 - Email issuing amended

	1		T
		terms 19.01.21 - Email from agent regarding solicitors quote 26.01.22 - Email responding to	
		I =	
		various points raised in the heads	
		of terms and response from agent	
		31.01.22 - Email with signed heads	
		of terms	
		28.01.22 - Email from agent	
		regarding solicitors fees	
		09.03.22 - Email from agent	
		requesting update on solicitors	
		instruction	
		19.04.22 - Email to notify of	
		proposed walkover	
		12.05.22 - Email to arrange access	
		for GI surveys	
		13.05.22 - Email regarding GI	
		surveys	
		28.06.22 - Email regarding GI	
		surveys	
		11.07.22 - Email to agent	
		regarding GI surveys.	
		22.07.22 - Email to agent	
		regarding GI surveys.	
		29.07.22 - Email to agent	
		regarding GI surveys.	
		10.08.22 - Email to agent	
		regarding GI surveys.	
		18.08.22 - Email regarding GI	
		surveys.	
		18.08.22 - Phone call with agent	
		regarding GI surveys.	
		25.02.21 - Letter - Request to	
		enter, survey access license	
		18.03.21 - Returned license for	
		surveys	
		25.03.21 - Email to confirm	
		instruction	
		04.08.21 - Letter updating on	
	Manual Diagram Famo	project and confirming lands rights	
I Martin Richard I	Mount Pleasant Farm	will be required	
Perry	Hinton Road	22.10.21 - letter - issue of heads of	Josh Balsdon -
Helen Elizabeth	Childswickham	heads of terms	Carver Knowles
Perry	Broadway WR12 7HZ	05.11.21 - Email from agent	
	VV Z /	providing initial comments on	
		heads of terms	
		15.11.21 - Email additional	
		comments received from agent on	
		proposed terms	
		22.11.21 - Email from agent	
		requesting extension to incentive	
		period	
		29.11.21 - Email from agent	

requesting additional information on lagoon area 30.11.21 - Email from agent with comments on draft terms and marked up plan 01.12.21 - Email with 'appendix 1' from agent proposed to be annexed to the agreement 02.12.21 Telephone discussing proposed terms 03.12.21 - Email with agent confirming extension of incentive period 03.12.21 - Letter from agent raising concerns with the project 08.12.21 - Email from agent with additional comments on heads of terms and comparable evidence for land sales 09.12.21 - Telephone call with agent discussing proposed terms 15.12.21 - Telephone call with agent discussing proposed terms 17.12.21 - Email response with further marked up heads of terms and response on comparable evidence provided 17.12.21 - Email from agent clarifying evidence provided 22.12.21 - Email sent to agent with code of practice and deed of grant 05.01.22 - Email from Agent clarifying if document have been issued directly to landowners and response from FG 11.01.22 - Meeting with Agent to discuss terms 12.01.22 - Email from agent with comparable evidence schedule 17.01.22 - Email issuing amended terms 20.01.22 Meeting with landowner, agent, NG and FG 24.01.22 - Email with revised heads of terms 26.01.22 - Email providing updated drafts with clean plan 28.01.22 - Email from agent regarding solicitors fees 31.01.22 - Email from agent with signed heads of terms 09.03.22 - Email from agent requesting update on solicitors instruction 04.04.22 - Email from agent

			<u> </u>
		requesting update on solicitors	
		instruction	
		19.04.22 - Email to notify of	
		proposed walkover	
		12.05.22 - Email to arrange access	
		for GI surveys	
		13.05.22 - Email regarding GI	
		surveys	
		17.05.22 - Email to agent	
		regarding GI surveys.	
		24.05.22 - Email to agent	
		regarding GI surveys.	
		25.05.22 - Email to agent	
		regarding walkover survey.	
		30.05.22 - Email to agent	
		3	
		regarding GI surveys. 20.06.22 - Email to agent	
)	
		regarding GI surveys.	
		21.06.22 - Email to agent	
		regarding GI surveys.	
		28.06.22 - Email to agent	
		regarding GI surveys.	
		11.07.22 - Email to agent	
		regarding GI surveys.	
		14.07.22 - Email to agent	
		regarding GI surveys.	
		25.07.22 - Email to agent	
		regarding GI surveys.	
		27.07.22 - Email to agent	
		regarding GI surveys.	
		29.07.22 - Email to agent	
		regarding GI surveys.	
		10.08.22 - Email to agent	
		regarding GI surveys.	
		22.08.22 - Email to agent	
		regarding additional claim for GI	
		surveys.	
		26.08.22 - Email to agent	
		regarding claim for GI surveys.	
		09.09.22 - Email to agent	
		regarding claim for GI surveys.	
		26.09.22 - Email to agent	
		regarding claim for GI surveys.	
		regarding didnin for or surveys.	
The House of The		25.02.21 - Letter - Request to	
Open Door	House of the Open	enter, survey access license	
Community Trust,	Door Community	24.03.21 - Signed survey consent	
Thomas Patrick	Trust	received	
	Childswickham		
Gorman,	House	04.08.21 - Letter updating on	Adrian Cannon
Maria Skorupska,	Buckland Road	project and confirming lands rights	
Klara Smrcinova	Childswickham	will be required	
and	Broadway	06.09.21 - Email from agent	
Lynda Denise	WR12 7HH	confirming ownership details and	
Watson		instruction	
		22.10.21 - Letter and Heads of	

		terms issued	
		26.10.21 - Email to agent proving	
		a copy of the terms issued	
		17.11.21 - Telephone call with	
		agent to discuss terms and	
		additional documents	
		18.11.21 - Email to agent providing	
		additional documents requested	
		04.12.21 - Email from agent with	
		comparable land sales	
		08.12.21 - Email from agent	
		seeking confirmation of receipt	
		14.12.21 - Response to agent	
		providing clarity on extension to	
		incentive period	
		22.12.21 - Email sent to agent with	
		code of practice and deed of grant	
		18.01.22 - Email from agent	
		chasing comparable data	
		21.01.22 - Email from agent	
		requesting clarity on incentive	
		deadline	
		28.01.22 - Email to agent providing	
		comparable data and incentive	
		deadline	
		02.02.22 - Email from agent	
		confirming advice to client to	
		accept proposed terms	
		03.02.22 - Confirmation of	
		accepted terms and solicitors	
		details	
		04.02.22 - Confirmation of	
		solicitors details from agent	
		10.02.22 - updated terms issued to	
		reflect terms agreed via	
		correspondence	
		14.02.22 - Email from agent	
		containing signed heads of terms	
		26.05.22 - Email to arrange access	
		for GI surveys	
		22.08.22 - Email regarding water	
		monitoring equipment.	
		25.02.21 - Letter - Request to	
		enter, survey access license	
	Avondale House	25.03.21 - Email to confirm	
	Hinton Road	instruction	
Rosemary	Childswickham	01.04.21 - Returned license for	Josh Balsdon -
Shufflebotham	Broadway	surveys	Carver Knowles
	Worcestershire	14.04.21 - Email from agent	
	WR12 7HZ	regarding surveys access license	
		04.08.21 - Letter updating on	
		project and confirming lands rights	
		will be required	
L	I.	<u>'</u>	

04.08.21 - Email from agent
confirming change in ownership
22.10.21 - letter - issue of heads of
heads of terms
05.11.21 - Email from agent
providing initial comments on
heads of terms
15.11.21 - Email additional
comments received from agent on
proposed terms
22.11.21 - Email from agent
requesting extension to incentive
period
01.12.21 - Email with 'appendix 1'
from agent proposed to be annexed
to the agreement
01.12.21 - Email from agent with
comments on proposed terms and
marked up plan.
02.12.21 - Telephone call
discussing proposed terms
03.12.21 - Email with agent
confirming extension of the
incentive period
03.12.21 - Letter from agent
raising concerns with the project
08.12.21 - Email from agent with
additional comments on heads of
terms and comparable evidence for
land sales
09.12.21 - Telephone call with
agent discussing proposed terms
15.12.21 - Telephone call with
agent discussing proposed terms
17.12.21 - Email response with
further marked up heads of terms
and response on comparable
evidence provided
17.12.21 - Email from agent
clarifying evidence provided
22.12.21 - Email sent to agent with
code of practice and deed of grant
05.01.22 - Email from Agent
clarifying if document have been
issued directly to landowners and
response from FG
11.01.22 - Meeting with Agent to
discuss terms
12.01.22 - Email from agent with
comparable evidence schedule
17.01.22 - Email issuing amended
terms
19.01.22 - Email with final
comments from agent on heads of
terms

		26.01.22 - Email issuing agreed copy of heads of terms 01.02.22 - Email from agent with signed heads of terms 28.01.22 - Email from agent regarding solicitors fees 09.03.22 - Email from agent requesting update on solicitors instruction 19.04.22 - Email to notify of proposed walkover 12.05.22 - Email to arrange access for GI surveys 13.05.22 - Email regarding GI surveys 28.06.2022 - Email regarding GI surveys 30.05.22 - Email regarding GI surveys 30.06.22 - Email to agent regarding GI surveys. 30.06.22 - Email to agent regarding GI works. 07.07.22 - Email to agent regarding GI works. 11.07.22 - Email to agent regarding GI works 13.07.22 - Email to agent regarding GI works. 29.07.22 - Email to agent regarding GI works. 29.07.22 - Email to agent regarding GI surveys. 04.08.22 - Phone call regarding GI surveys. 04.08.22 - Email to agent regarding GI surveys.	
Sarah Jane Day Martin John Day Catherine Wilson Ian John Wilson	Greet Farm Greet Road Winchcombe Cheltenham Gloucestershire GL54 5LB	25.02.21 - Letter - Request to enter, survey access license 04.08.21 - Letter updating on project and confirming lands rights will be required 22.10.21 - Letter - issue of heads of heads of terms 12.11.21 - Email from landowner with signed heads of terms attached and confirmation of receipt and solicitors details 26.03.22 - Email to landowner regarding upcoming surveys 31.03.22 - telephone call / Email	

		confirming bank details and discussing survey access 12.05.22 - Email to arrange access for GI surveys 23.06.22 - Telephone call to discuss payments 31.05.22 - Telephone call to discuss access for GI surveys 31.05.22 - Email to discuss GI surveys 28.06.22 - Email regarding GI surveys 01.07.22 - Email to landowner regarding GI surveys. 19.07.22 - Email to landowner regarding GI surveys. 10.08.22 - Phone call with landowner regarding works. 17.08.22 - site meeting with landowner to review GI works completed. 26.08.22 - Email to agent regarding claim for GI works.	
Mark John Russell	The Willows Wormington Broadway Worcestershire WR12 7NL	25.02.21 - Letter - Request to enter, survey access license 04.08.21 - Letter updating on project and confirming lands rights will be required 01.09.21 - Letter - Further request to enter survey access license 22.10.21 - Letter issuing heads of terms 05.11.21 - Email from agent providing initial comments on heads of terms 09.11.21 - Email from agent with additional comments on the proposed terms and response provided 15.11.21 - Email from agent requesting word copy of terms proposed 15.11.21 - Email additional comments received from agent on proposed terms 16.11.21 - Telephone call with Andrew discussing terms 22.12.21 - Email issuing revised terms, code of practice and draft deed 12.01.22 - Email from agent with crop loss claim for drainage works 14.01.22 - Email from agent with response on proposed terms	Andrew Troughton - Carver Knowles

03.02.22 - Email to agent
addressing all outstanding items
raised and response from agent
04.02.22 - Email further response
from agent on items proposed and
response from FG
07.02.22 - Email from agent in
response to terms issued and
comments
15.02.22 - Email from agent
confirming approval in principle of
easement heads of terms but not
compound area
17.02.22 - Email to agent attaching
updated heads of terms for
easement
11.03.22 - Email to agent
confirming process for drainage
matters to follow
08.04.22 - Email regarding
payment date for drainage works
19.04.22 - Email from agent
regarding payment and response
from NG
27.04.22 - Email from agent to
confirm payment hasn't been
received
11.05.22 - Email to confirm bank
details for outstanding payment
12.05.22 - Email regarding GI surveys
12.05.22 - Email regarding GI
12.05.22 - Email regarding GI surveys
12.05.22 - Email regarding GI surveys 12.05.22 - Email from agent confirming bank details and that's
12.05.22 - Email regarding GI surveys 12.05.22 - Email from agent confirming bank details and that's further repair hasn't been
12.05.22 - Email regarding GI surveys 12.05.22 - Email from agent confirming bank details and that's further repair hasn't been undertaken on the concrete track
12.05.22 - Email regarding GI surveys 12.05.22 - Email from agent confirming bank details and that's further repair hasn't been undertaken on the concrete track 27.05.22 - Email from agent
12.05.22 - Email regarding GI surveys 12.05.22 - Email from agent confirming bank details and that's further repair hasn't been undertaken on the concrete track
12.05.22 - Email regarding GI surveys 12.05.22 - Email from agent confirming bank details and that's further repair hasn't been undertaken on the concrete track 27.05.22 - Email from agent confirming payment received for
12.05.22 - Email regarding GI surveys 12.05.22 - Email from agent confirming bank details and that's further repair hasn't been undertaken on the concrete track 27.05.22 - Email from agent confirming payment received for drainage but not crop loss
12.05.22 - Email regarding GI surveys 12.05.22 - Email from agent confirming bank details and that's further repair hasn't been undertaken on the concrete track 27.05.22 - Email from agent confirming payment received for drainage but not crop loss 14.06.22 - Email regarding walkover surveys
12.05.22 - Email regarding GI surveys 12.05.22 - Email from agent confirming bank details and that's further repair hasn't been undertaken on the concrete track 27.05.22 - Email from agent confirming payment received for drainage but not crop loss 14.06.22 - Email regarding
12.05.22 - Email regarding GI surveys 12.05.22 - Email from agent confirming bank details and that's further repair hasn't been undertaken on the concrete track 27.05.22 - Email from agent confirming payment received for drainage but not crop loss 14.06.22 - Email regarding walkover surveys 12.05.22 - Email regarding GI
12.05.22 - Email regarding GI surveys 12.05.22 - Email from agent confirming bank details and that's further repair hasn't been undertaken on the concrete track 27.05.22 - Email from agent confirming payment received for drainage but not crop loss 14.06.22 - Email regarding walkover surveys 12.05.22 - Email regarding GI surveys 14.06.22 - Email regarding
12.05.22 - Email regarding GI surveys 12.05.22 - Email from agent confirming bank details and that's further repair hasn't been undertaken on the concrete track 27.05.22 - Email from agent confirming payment received for drainage but not crop loss 14.06.22 - Email regarding walkover surveys 12.05.22 - Email regarding GI surveys 14.06.22 - Email regarding walkover surveys
12.05.22 - Email regarding GI surveys 12.05.22 - Email from agent confirming bank details and that's further repair hasn't been undertaken on the concrete track 27.05.22 - Email from agent confirming payment received for drainage but not crop loss 14.06.22 - Email regarding walkover surveys 12.05.22 - Email regarding GI surveys 14.06.22 - Email regarding
12.05.22 - Email regarding GI surveys 12.05.22 - Email from agent confirming bank details and that's further repair hasn't been undertaken on the concrete track 27.05.22 - Email from agent confirming payment received for drainage but not crop loss 14.06.22 - Email regarding walkover surveys 12.05.22 - Email regarding GI surveys 14.06.22 - Email regarding walkover surveys 14.06.22 - Email regarding walkover surveys 15.06.22 - Email with crop loss
12.05.22 - Email regarding GI surveys 12.05.22 - Email from agent confirming bank details and that's further repair hasn't been undertaken on the concrete track 27.05.22 - Email from agent confirming payment received for drainage but not crop loss 14.06.22 - Email regarding walkover surveys 12.05.22 - Email regarding GI surveys 14.06.22 - Email regarding walkover surveys 15.06.22 - Email regarding walkover surveys 15.06.22 - Email with crop loss claim forms for landowners
12.05.22 - Email regarding GI surveys 12.05.22 - Email from agent confirming bank details and that's further repair hasn't been undertaken on the concrete track 27.05.22 - Email from agent confirming payment received for drainage but not crop loss 14.06.22 - Email regarding walkover surveys 12.05.22 - Email regarding GI surveys 14.06.22 - Email regarding walkover surveys 15.06.22 - Email regarding walkover surveys 15.06.22 - Email with crop loss claim forms for landowners signature
12.05.22 - Email regarding GI surveys 12.05.22 - Email from agent confirming bank details and that's further repair hasn't been undertaken on the concrete track 27.05.22 - Email from agent confirming payment received for drainage but not crop loss 14.06.22 - Email regarding walkover surveys 12.05.22 - Email regarding GI surveys 14.06.22 - Email regarding GI surveys 14.06.22 - Email regarding walkover surveys 15.06.22 - Email with crop loss claim forms for landowners signature 22.06.22 - Signed claim forms
12.05.22 - Email regarding GI surveys 12.05.22 - Email from agent confirming bank details and that's further repair hasn't been undertaken on the concrete track 27.05.22 - Email from agent confirming payment received for drainage but not crop loss 14.06.22 - Email regarding walkover surveys 12.05.22 - Email regarding GI surveys 14.06.22 - Email regarding walkover surveys 15.06.22 - Email regarding walkover surveys 15.06.22 - Email with crop loss claim forms for landowners signature 22.06.22 - Signed claim forms received for crop loss claim and
12.05.22 - Email regarding GI surveys 12.05.22 - Email from agent confirming bank details and that's further repair hasn't been undertaken on the concrete track 27.05.22 - Email from agent confirming payment received for drainage but not crop loss 14.06.22 - Email regarding walkover surveys 12.05.22 - Email regarding GI surveys 14.06.22 - Email regarding walkover surveys 15.06.22 - Email with crop loss claim forms for landowners signature 22.06.22 - Signed claim forms received for crop loss claim and confirmation from agent that the
12.05.22 - Email regarding GI surveys 12.05.22 - Email from agent confirming bank details and that's further repair hasn't been undertaken on the concrete track 27.05.22 - Email from agent confirming payment received for drainage but not crop loss 14.06.22 - Email regarding walkover surveys 12.05.22 - Email regarding GI surveys 14.06.22 - Email regarding GI surveys 15.06.22 - Email with crop loss claim forms for landowners signature 22.06.22 - Signed claim forms received for crop loss claim and confirmation from agent that the landowner will not consider voluntary agreements until monies
12.05.22 - Email regarding GI surveys 12.05.22 - Email from agent confirming bank details and that's further repair hasn't been undertaken on the concrete track 27.05.22 - Email from agent confirming payment received for drainage but not crop loss 14.06.22 - Email regarding walkover surveys 12.05.22 - Email regarding GI surveys 14.06.22 - Email regarding GI surveys 15.06.22 - Email regarding walkover surveys 15.06.22 - Email with crop loss claim forms for landowners signature 22.06.22 - Signed claim forms received for crop loss claim and confirmation from agent that the landowner will not consider
12.05.22 - Email regarding GI surveys 12.05.22 - Email from agent confirming bank details and that's further repair hasn't been undertaken on the concrete track 27.05.22 - Email from agent confirming payment received for drainage but not crop loss 14.06.22 - Email regarding walkover surveys 12.05.22 - Email regarding GI surveys 14.06.22 - Email regarding GI surveys 15.06.22 - Email regarding walkover surveys 15.06.22 - Email with crop loss claim forms for landowners signature 22.06.22 - Signed claim forms received for crop loss claim and confirmation from agent that the landowner will not consider voluntary agreements until monies received and concrete repaired,

voluntary agreements 04.07.22 - Email from agent confirming monies received and landowner will consider terms once repair is undertaken to the track. 25.07.22 - telephone message and email regarding specification for concrete track repair 28.07.22 - Email and message to agent regarding GI works and concrete track repair 04.08.22 - Email and message for agent regarding date for concrete track repair and GI 09.08.22 - Telephone call and emails to agent regarding GI works and notice in respect of GI 10.08.22 - Telephone call to agent in relation to the GI works. 25.08.22 - Email to agent regarding GI works following service of Notice. 31.08.22 - Email to agent regarding GI surveys. 31.08.22 - Email to agent regarding GI surveys. 01.09.22 - Email to agent regarding GI surveys. 01.09.22 - Email to agent regarding GI surveys. 28.09.22 - Email to agent regarding GI surveys. 30.09.22 - Email to agent regarding GI surveys. 30.09.21 - Letter - Request to enter, survey access license 26.05.21 - Meeting with landowner, agent, NG and FG to
confirming monies received and landowner will consider terms once repair is undertaken to the track. 25.07.22 - telephone message and email regarding specification for concrete track repair 28.07.22 - Email and message to agent regarding GI works and concrete track repair 04.08.22 - Email and message for agent regarding date for concrete track repair and GI 09.08.22 - Telephone call and emails to agent regarding GI works and notice in respect of GI 10.08.22 - Telephone call to agent in relation to the GI works. 25.08.22 - Email to agent regarding GI works following service of Notice. 31.08.22 - Email to agent regarding GI surveys. 31.08.22 - Email to agent regarding GI surveys. 31.08.22 - Email to agent regarding GI surveys. 31.09.22 - Email to agent regarding GI surveys. 28.09.22 - Email to agent regarding GI surveys. 30.09.22 - Emai
landowner will consider terms once repair is undertaken to the track. 25.07.22 - telephone message and email regarding specification for concrete track repair 28.07.22 - Email and message to agent regarding GI works and concrete track repair 04.08.22 - Email and message for agent regarding date for concrete track repair and GI 09.08.22 - Telephone call and emails to agent regarding GI works and notice in respect of GI 10.08.22 - Telephone call to agent in relation to the GI works. 25.08.22 - Email to agent regarding GI works following service of Notice. 31.08.22 - Email to agent regarding GI surveys. 31.08.22 - Email to agent regarding GI surveys. 31.08.22 - Email to agent regarding GI surveys. 28.09.22 - Email to agent regarding GI surveys. 30.09.22 - Email to agent regarding GI surveys.
repair is undertaken to the track. 25.07.22 - telephone message and email regarding specification for concrete track repair 28.07.22 - Email and message to agent regarding GI works and concrete track repair 04.08.22 - Email and message for agent regarding date for concrete track repair and GI 09.08.22 - Telephone call and emails to agent regarding GI works and notice in respect of GI 10.08.22 - Telephone call to agent in relation to the GI works. 25.08.22 - Email to agent regarding GI works following service of Notice. 31.08.22 - Email to agent regarding GI surveys. 31.08.22 - Email to agent regarding GI surveys. 01.09.22 - Email to agent regarding GI surveys. 01.09.22 - Email to agent regarding GI surveys. 28.09.22 - Email to agent regarding GI surveys.
25.07.22 - telephone message and email regarding specification for concrete track repair 28.07.22 - Email and message to agent regarding GI works and concrete track repair 04.08.22 - Email and message for agent regarding date for concrete track repair and GI 09.08.22 - Telephone call and emails to agent regarding GI works and notice in respect of GI 10.08.22 - Telephone call to agent in relation to the GI works. 25.08.22 - Email to agent regarding GI works following service of Notice. 31.08.22 - Email to agent regarding GI surveys. 31.08.22 - Email to agent regarding GI surveys. 01.09.22 - Email to agent regarding GI surveys. 01.09.22 - Email to agent regarding GI surveys. 28.09.22 - Email to agent regarding GI surveys. 30.09.22 - Email to agent regarding GI surveys. 30.09.22 - Email to agent regarding GI surveys. 30.09.22 - Email to agent regarding GI surveys. 31.08.22 - Email to agent regarding GI surveys. 31.09.22 - Email to agent regarding GI surveys.
email regarding specification for concrete track repair 28.07.22 - Email and message to agent regarding GI works and concrete track repair 04.08.22 - Email and message for agent regarding date for concrete track repair and GI 09.08.22 - Telephone call and emails to agent regarding GI works and notice in respect of GI 10.08.22 - Telephone call to agent in relation to the GI works. 25.08.22 - Email to agent regarding GI works following service of Notice. 31.08.22 - Email to agent regarding GI surveys. 31.08.22 - Email to agent regarding GI surveys. 01.09.22 - Email to agent regarding GI surveys. 28.09.22 - Email & telephone call with agent regarding GI surveys.
concrete track repair 28.07.22 - Email and message to agent regarding GI works and concrete track repair 04.08.22 - Email and message for agent regarding date for concrete track repair and GI 09.08.22 - Telephone call and emails to agent regarding GI works and notice in respect of GI 10.08.22 - Telephone call to agent in relation to the GI works. 25.08.22 - Email to agent regarding GI works following service of Notice. 31.08.22 - Email to agent regarding GI surveys. 31.08.22 - Email to agent regarding GI surveys. 01.09.22 - Email to agent regarding GI surveys. 28.09.22 - Email to agent regarding GI surveys. 29.09.22 - Email to agent regarding GI surveys. 20.09.22 - Email to agent regarding GI surveys.
28.07.22 - Email and message to agent regarding GI works and concrete track repair 04.08.22 - Email and message for agent regarding date for concrete track repair and GI 09.08.22 - Telephone call and emails to agent regarding GI works and notice in respect of GI 10.08.22 - Telephone call to agent in relation to the GI works. 25.08.22 - Email to agent regarding GI works following service of Notice. 31.08.22 - Email to agent regarding GI surveys. 31.08.22 - Email to agent regarding GI surveys. 31.08.22 - Email to agent regarding GI surveys. 01.09.22 - Email to agent regarding GI surveys. 28.09.22 - Email to agent regarding GI surveys. 28.09.22 - Email to agent regarding GI surveys. 30.09.22 - Email to agent regarding GI surveys. 30.09.22 - Email to agent regarding GI surveys. 30.09.21 - Email to agent regarding GI surveys.
agent regarding GI works and concrete track repair 04.08.22 - Email and message for agent regarding date for concrete track repair and GI 09.08.22 - Telephone call and emails to agent regarding GI works and notice in respect of GI 10.08.22 - Telephone call to agent in relation to the GI works. 25.08.22 - Email to agent regarding GI works following service of Notice. 31.08.22 - Email to agent regarding GI surveys. 31.08.22 - Email to agent regarding GI surveys. 01.09.22 - Email to agent regarding GI surveys. 28.09.22 - Email to agent regarding GI surveys. 30.09.22 - Email to agent regarding GI surveys.
concrete track repair 04.08.22 - Email and message for agent regarding date for concrete track repair and GI 09.08.22 - Telephone call and emails to agent regarding GI works and notice in respect of GI 10.08.22 - Telephone call to agent in relation to the GI works. 25.08.22 - Email to agent regarding GI works following service of Notice. 31.08.22 - Email to agent regarding GI surveys. 31.08.22 - Email to agent regarding GI surveys. 01.09.22 - Email to agent regarding GI surveys. 01.09.22 - Email to agent regarding GI surveys. 28.09.22 - Email to agent regarding GI surveys. 28.09.22 - Email to agent regarding GI surveys. 30.09.22 - Email to agent regarding GI surveys. 30.09.22 - Email to agent regarding GI surveys.
04.08.22 - Email and message for agent regarding date for concrete track repair and GI 09.08.22 - Telephone call and emails to agent regarding GI works and notice in respect of GI 10.08.22 - Telephone call to agent in relation to the GI works. 25.08.22 - Email to agent regarding GI works following service of Notice. 31.08.22 - Email to agent regarding GI surveys. 31.08.22 - Email to agent regarding GI surveys. 01.09.22 - Email to agent regarding GI surveys. 28.09.22 - Email to agent regarding GI surveys. 28.09.22 - Email to agent regarding GI surveys. 28.09.22 - Email to agent regarding GI surveys. 30.09.22 - Email to agent regarding GI surveys. 30.09.22 - Email to agent regarding GI surveys.
agent regarding date for concrete track repair and GI 09.08.22 - Telephone call and emails to agent regarding GI works and notice in respect of GI 10.08.22 - Telephone call to agent in relation to the GI works. 25.08.22 - Email to agent regarding GI works following service of Notice. 31.08.22 - Email to agent regarding GI surveys. 31.08.22 - Email to agent regarding GI surveys. 01.09.22 - Email to agent regarding GI surveys. 01.09.22 - Email to agent regarding GI surveys. 28.09.22 - Email to agent regarding GI surveys. 30.09.22 - Email to agent regarding GI surveys. 25.02.21 - Letter - Request to enter, survey access license 26.05.21 - Meeting with
track repair and GI 09.08.22 - Telephone call and emails to agent regarding GI works and notice in respect of GI 10.08.22 - Telephone call to agent in relation to the GI works. 25.08.22 - Email to agent regarding GI works following service of Notice. 31.08.22 - Email to agent regarding GI surveys. 31.08.22 - Email to agent regarding GI surveys. 01.09.22 - Email to agent regarding GI surveys. 28.09.22 - Email to agent regarding GI surveys. 28.09.22 - Email to agent regarding GI surveys. 30.09.22 - Email to agent regarding GI surveys. 25.02.21 - Letter - Request to enter, survey access license 26.05.21 - Meeting with
09.08.22 - Telephone call and emails to agent regarding GI works and notice in respect of GI 10.08.22 - Telephone call to agent in relation to the GI works. 25.08.22 - Email to agent regarding GI works following service of Notice. 31.08.22 - Email to agent regarding GI surveys. 31.08.22 - Email to agent regarding GI surveys. 01.09.22 - Email to agent regarding GI surveys. 01.09.22 - Email to agent regarding GI surveys. 28.09.22 - Email to agent regarding GI surveys. 30.09.22 - Email to agent regarding GI surveys. 30.09.22 - Email of agent regarding GI surveys. 30.09.22 - Email of agent regarding GI surveys.
emails to agent regarding GI works and notice in respect of GI 10.08.22 - Telephone call to agent in relation to the GI works. 25.08.22 - Email to agent regarding GI works following service of Notice. 31.08.22 - Email to agent regarding GI surveys. 31.08.22 - Email to agent regarding GI surveys. 31.08.22 - Email to agent regarding GI surveys. 01.09.22 - Email to agent regarding GI surveys. 28.09.22 - Email to agent regarding GI surveys. 30.09.22 - Email to agent regarding GI surveys. 25.02.21 - Letter - Request to enter, survey access license 26.05.21 - Meeting with
and notice in respect of GI 10.08.22 - Telephone call to agent in relation to the GI works. 25.08.22 - Email to agent regarding GI works following service of Notice. 31.08.22 - Email to agent regarding GI surveys. 31.08.22 - Email to agent regarding GI surveys. 31.08.22 - Email to agent regarding GI surveys. 01.09.22 - Email to agent regarding GI surveys. 28.09.22 - Email to agent regarding GI surveys. 30.09.22 - Email to agent regarding GI surveys. 30.09.22 - Email to agent regarding GI surveys. 25.02.21 - Letter - Request to enter, survey access license 26.05.21 - Meeting with
10.08.22 - Telephone call to agent in relation to the GI works. 25.08.22 - Email to agent regarding GI works following service of Notice. 31.08.22 - Email to agent regarding GI surveys. 31.08.22 - Email to agent regarding GI surveys. 01.09.22 - Email to agent regarding GI surveys. 01.09.22 - Email to agent regarding GI surveys. 28.09.22 - Email to agent regarding GI surveys. 30.09.22 - Email to agent regarding GI surveys. 30.09.22 - Email & telephone call with agent regarding GI surveys.
in relation to the GI works. 25.08.22 - Email to agent regarding GI works following service of Notice. 31.08.22 - Email to agent regarding GI surveys. 31.08.22 - Email to agent regarding GI surveys. 01.09.22 - Email to agent regarding GI surveys. 28.09.22 - Email to agent regarding GI surveys. 28.09.22 - Email to agent regarding GI surveys. 30.09.22 - Email & telephone call with agent regarding GI surveys.
25.08.22 - Email to agent regarding GI works following service of Notice. 31.08.22 - Email to agent regarding GI surveys. 31.08.22 - Email to agent regarding GI surveys. 01.09.22 - Email to agent regarding GI surveys. 28.09.22 - Email to agent regarding GI surveys. 28.09.22 - Email to agent regarding GI surveys. 30.09.22 - Email & telephone call with agent regarding GI surveys. 25.02.21 - Letter - Request to enter, survey access license 26.05.21 - Meeting with
regarding GI works following service of Notice. 31.08.22 - Email to agent regarding GI surveys. 31.08.22 - Email to agent regarding GI surveys. 01.09.22 - Email to agent regarding GI surveys. 28.09.22 - Email to agent regarding GI surveys. 28.09.22 - Email to agent regarding GI surveys. 30.09.22 - Email & telephone call with agent regarding GI surveys. 25.02.21 - Letter - Request to enter, survey access license 26.05.21 - Meeting with
service of Notice. 31.08.22 - Email to agent regarding GI surveys. 31.08.22 - Email to agent regarding GI surveys. 01.09.22 - Email to agent regarding GI surveys. 28.09.22 - Email to agent regarding GI surveys. 28.09.22 - Email to agent regarding GI surveys. 30.09.22 - Email & telephone call with agent regarding GI surveys. 25.02.21 - Letter - Request to enter, survey access license 26.05.21 - Meeting with
31.08.22 - Email to agent regarding GI surveys. 31.08.22 - Email to agent regarding GI surveys. 01.09.22 - Email to agent regarding GI surveys. 28.09.22 - Email to agent regarding GI surveys. 30.09.22 - Email to agent regarding GI surveys. 30.09.22 - Email & telephone call with agent regarding GI surveys.
regarding GI surveys. 31.08.22 - Email to agent regarding GI surveys. 01.09.22 - Email to agent regarding GI surveys. 28.09.22 - Email to agent regarding GI surveys. 30.09.22 - Email & telephone call with agent regarding GI surveys. 25.02.21 - Letter - Request to enter, survey access license 26.05.21 - Meeting with
31.08.22 - Email to agent regarding GI surveys. 01.09.22 - Email to agent regarding GI surveys. 28.09.22 - Email to agent regarding GI surveys. 30.09.22 - Email & telephone call with agent regarding GI surveys. 25.02.21 - Letter - Request to enter, survey access license 26.05.21 - Meeting with
regarding GI surveys. 01.09.22 - Email to agent regarding GI surveys. 28.09.22 - Email to agent regarding GI surveys. 30.09.22 - Email & telephone call with agent regarding GI surveys. 25.02.21 - Letter - Request to enter, survey access license 26.05.21 - Meeting with
01.09.22 - Email to agent regarding GI surveys. 28.09.22 - Email to agent regarding GI surveys. 30.09.22 - Email & telephone call with agent regarding GI surveys. 25.02.21 - Letter - Request to enter, survey access license 26.05.21 - Meeting with
regarding GI surveys. 28.09.22 - Email to agent regarding GI surveys. 30.09.22 - Email & telephone call with agent regarding GI surveys. 25.02.21 - Letter - Request to enter, survey access license 26.05.21 - Meeting with
28.09.22 - Email to agent regarding GI surveys. 30.09.22 - Email & telephone call with agent regarding GI surveys. 25.02.21 - Letter - Request to enter, survey access license 26.05.21 - Meeting with
regarding GI surveys. 30.09.22 - Email & telephone call with agent regarding GI surveys. 25.02.21 - Letter - Request to enter, survey access license 26.05.21 - Meeting with
30.09.22 - Email & telephone call with agent regarding GI surveys. 25.02.21 - Letter - Request to enter, survey access license 26.05.21 - Meeting with
with agent regarding GI surveys. 25.02.21 - Letter - Request to enter, survey access license 26.05.21 - Meeting with
25.02.21 - Letter - Request to enter, survey access license 26.05.21 - Meeting with
enter, survey access license 26.05.21 - Meeting with
26.05.21 - Meeting with
landowner agent NG and EG to
landowner, agent, No and To to
discuss scheme and outstanding
issues
24.06.21 - Email to agent
requesting walkover access
Manor Farm 24.06.21 - Email from agent in
Gardenwise Wormington relation to track repair required Andrew
Broadway 104.08.21 - Letter updating on Troughton -
Limited Worcestershire project and confirming lands rights Carver Knowles
WR12 7NL will be required
01.09.21 - Letter - Further request
to enter survey access license
02.09.21 - Email from agent
regarding exposed wire on concrete
track
19.10.21 - Email from agent for
update on drainage matters
22.10.21 - Letter issuing heads of
terms

22.10.21 - Email from agent
regarding drainage issue and other
outstanding matters that the
landowner has with NG
05.11.21 - Email from agent
providing initial comments on
heads of terms
08.11.21 - Email from agent
regarding combined approach, fees
and to arrange a meeting
09.11.21 - Email from agent with
additional comments on the
proposed terms and response
provided and email regarding draft
deed of easement
09.11.22 - Email to agent
addressing multiple points on draft
heads of terms
12.11.22 - Emails from agent
regarding NG standard payments,
compensation provisions, plans
and outstanding matters between
the landowner and NG.
15.11.21 - Email from agent
requesting word copy of terms
proposed
15.11.21 - Email additional
comments received from agent on
proposed terms
16.11.21 - Telephone call with
Andrew discussing terms
19.11.21 - Email to agent with
comments on heads of terms
19.11.21 - Meeting with
landowner, agent and FG to discuss
terms and outstanding issues
01.12.21 - Email from agent
confirming outstanding queries
03.12.21 - Letter from agent
raising concerns with the project
10.12.21 - Email to agent
requesting a meeting to discuss
outstanding matters
13.12.21 - Email from agent raising
outstanding queries
21.12.21 - Email from agent raising
payment query of draining invoice
22.12.21 - Email issuing revised
terms, code of practice and draft
deed
12.01.22 - Email from agent with
crop loss claim for drainage works
14.01.22 - Email from agent with
response on proposed terms
03.02.22 - Email to agent
55.52.22 Email to agent

addressing all outstanding items raised and response from agent 04.02.22 - Email further response from agent on items proposed and response from FG 07.02.22 - Email from agent in response to terms issued and comments 15.02.22 - Email from agent confirming approval in principle of easement heads of terms but not compound area 18.02.22 - Email from agent to seek update on various matters and response from FG 18.02.22 - Email from agent confirming that they are unwilling to move forward with the heads of terms as proposed 02.03.22 -Email to agent confirming acknowledgement of his clients position and that NG are open to reaching an agreement should they re-consider 02.03.22 - Email from agent confirming that the landowner will consider a future offer if one is made. 11.03.22 - Email to agent confirming process for drainage matters to follow 08.04.22 - Email regarding payment date for drainage works 19.04.22 - Email from agent regarding payment and response from NG 27.04.22 - Email from agent to confirm payment hasn't been received 11.05.22 - Email issuing revised 11.05.22 - Email response from agent confirming the terms haven't been reviewed 11.05.22 - Email to confirm bank details for outstanding payment 12.05.22 - Email from agent confirming bank details and that's further repair hasn't been undertaken on the concrete track 27.05.22 - Email from agent confirming payment received for drainage but not crop loss

27.05.22 - Email to

confirming proposals regarding

agent

drainage and response from agent 30.05.22 - Email back to agent on proposed terms payments 15.06.22 - Email from agent on terms and response from FG 15.06.22 - Telephone call to agent to discuss terms proposed and no response received 15.06.22 - Email with crop loss claim forms for landowners signature 22.06.22 - Signed claim forms received for crop loss claim and confirmation from agent that the landowner will not consider voluntary agreements until monies received and concrete repaired, 22.06.22 -Email to agent regarding payment date and feedback on terms 22.06.22 -Email to agent regarding their position 12.05.22 - Email regarding GI surveys 14.06.22 Email regarding walkover surveys 25.07.22 - telephone message and email regarding specification for concrete track repair 28.07.22 - Email and message to agent regarding GI works and concrete track repair 04.08.22 - Email and message for agent regarding date for concrete track repair and GI 09.08.22 - Telephone call and emails to agent regarding GI works and notice in respect of GI 10.08.22 - Telephone call to agent in relation to the GI works. 18.08.22 - Telephone message to agent regarding voluntary terms 19.08.22 - Email to regarding voluntary terms issued. 25.08.22 -Email to agent GI works following regarding service of Notice. 31.08.22 - Email agent regarding GI surveys. 31.08.22 - Email agent regarding GI surveys. 01.09.22 -Email agent regarding GI surveys. 28.09.22 -Email agent

73

		regarding GI surveys.	
		30.09.22 - Email & telephone call	
		with agent regarding GI surveys.	
		25.02.21 - Letter - Request to	
		enter, survey access license	
		14.06.21 Emails regarding survey	
		access	
		28.07.21 Email - further survey	
		access	
		02.09.21 - Letter updating on	
		project and confirming lands rights	
		will be required	
		01.09.21 - Letter - Further request	
		to enter survey access license	
		10.09.21 - Email regarding survey	
		access	
		21.09.21 - Telephone call and	
		email - providing update on the	
		project	
		13.10.21 - Telephone call to	
		discuss issue of heads of terms	
		22.10.21 - Letter / Email - Heads of	
		terms issued	
		30.11.21 - Email / telephone call -	
		follow up correspondence on	
		incentive payment issued	
The Wyggeston's	Wyggeston's House	3.12.21 - Telephone Call -	Andrew
Hospital and	160 Hinckley Road	discussing terms and project	Robinson -
Branch Trustee	Leicester	06.01.22 - Email	Andrew
Branen Trastee	LE3 0UX	26.01.212- Telephone Call -	Granger
		chasing terms	
		27.01.22 - Telephone Call - chasing	
		terms	
		27.01.22 - Email - requesting	
		feedback on terms offered	
		28.01.22 - Telephone Call -	
		attempt to speak to Andrew	
		4.02.22 - Email / Telephone Call -	
		to seek update on terms	
		11.02.22 - Telephone Call -	
		attempt to speak to Andrew	
		14.02.22 - Letter - Summary of	
		engagement log and request for	
		engagement on voluntary terms	
		25.02.22 - Email - regarding	
		disturbance and project proposals	
		29.03.22 - Email - requesting	
		walkover access	
		17.05.22 - Email - information	
		regarding GI works 19.05.22 - Email regarding tenants	
		details and meeting organisation	
		26.05.22 - Meeting with Andrew,	
		John Folkes and NG to discuss	
Î.	1	TO UISCUSS	

		,	
		proposed works, GI works and	
		understand issues surrounding	
		entering voluntary agreements 27.05.22 - Email - Follow up	
		regarding GI works and site	
		meeting.	
		31.05.22 - Email - Further email	
		regarding GI works	
		06.06.22 - Phone call with tenant	
		regarding GI works.	
		10.06.22 - Letter/Email - Additional	
		terms issued with revised plan	
		10.06.22 - Meeting with John	
		Fowke's to discuss GI works.	
		24.06.22 - Phone call with tenant	
		regarding GI works. 12.07.22 - Email from agent	
		regarding changes made to the	
		agreed survey access	
		13.07.22 - Response to agent	
		confirming receipt	
		09.08.22 - Phone call with tenant	
		17.08.22 - Phone call with tenant	
		22.08.22 - Phone call with tenant	
		23.08.22 - Site meeting with	
		tenant to review GI works.	
		02.12.21 - Email to updating on	
		project and land rights required.	
		03.12.22 - Email to discuss	
		agreement and rights	
		16.12.21 - Email to discuss	
		agreement and rights 04.01.22 - Email to discuss	
		agreement and rights	
	First Floor North	07.01.22 - Email to discuss	
	Station House	consents	
	500 Elder Gate	01.02.22 - Email to issue HoT's	
Canal & River	Milton Keynes MK9 1BB	01.02.22 - Phone call regarding	Jacquie Watt
Trust	PIKS 100	HoT's	Jacquic Watt
	Acting as Trustee of	14.02.22 - Email regarding	
	the Waterways	voluntary agreement.	
	Infrastructure Trust	25.03.22 - Email to confirm rights 14.04.22 - Email to confirm	
		solicitor information	
		04.05.22 - Email to confirm CPO	
		timescales	
		04.05.22 - Email to request	
		engineering consent	
		28.06.22 - Email regarding project	
		interaction with undertaking.	
		29.06.22 - Email regarding	

			voluntary agreement. 06.09.22 - Phone call regarding voluntary agreement. 06.09.22 - Email regarding voluntary agreement. 07.09.22 - Email regarding voluntary agreement. 20.09.22 - Phone call regarding voluntary agreement. 21.09.22 - Phone call regarding voluntary agreement. 27.09.22 - Phone call regarding voluntary agreement. 27.09.22 - Phone call regarding voluntary agreement.	
David Huck Farms Limited	Harborough F Farm Churchover Rugby Warwickshire CV23 0ER	Fields	25.02.21 - Letter - Request to enter, survey access license 02.09.21 - Letter updating on project and confirming lands rights will be required 13.09.21 - Telephone call discussing project, and providing timelines 22.09.21 - Email regarding survey access license 13.10.21 - Telephone call to update on timelines 14.10.22 - Telephone call with landowner regarding issue of terms and unregistered land 22.10.21 - Letter issuing heads of terms 25.10.21 - Telephone call regarding terms issued and impact on trees 17.11.21 - Telephone call, agent confirmed she has recommended the proposed terms to her client 23.11.21 - Telephone call / Email from agent raising points from the heads of terms and response back 24.11.21 - telephone call / Email confirmation from the agent on proposed terms and confirmation of receipt 28.03.22 - Email to arrange site meeting and email regarding consideration 29.03.22 - Email to arrange meeting 30.03.22 - Meeting with landowner, NG and FG to discuss trees impacted by the project 05.04.22 - Email from agent for confirmation on tree protection 12.05.22 - Email regarding GI	Carter Jonas

		surveys 24.05.22 - Email regarding GI surveys 31.05.22 - Email regarding trees 13.06.22 - Email regarding trees 28.06.22 - Email regarding trees 28.06.22 - Email regarding GI surveys 01.07.22 - Email regarding GI surveys. 12.07.22 - Email regarding GI surveys. 13.07.22 - Email regarding GI surveys. 23.08.22 - Phone call with agent regarding GI surveys. 09.09.22 - Email regarding drainage. 09.09.22 - Phone call regarding drainage. 22.09.22 - Email to agent regarding voluntary agreement.	
Andrew William Clarke	Cross Farm Moss Lane Skelmersdale WN8 9TJ	25.02.21 - Letter - Request to enter, survey access license 01.09.21 - Letter - Further request to enter survey access license 02.09.21 - Letter updating on project and confirming lands rights will be required 17.02.22 - Email to agent confirming instruction and providing project info along with voluntary terms proposed 18.02.22 - Email from agent confirming instruction 02.03.22 - Telephone call to get update on terms 17.03.22 - Email to agent regarding voluntary terms 29.03.22 - Email to agent seeking feedback on proposed terms 30.03.22 - Email / telephone call to discuss proposed terms and agents fees. 30.03.22 - telephone call to discuss terms 31.03.22 - Email to confirm approval of terms and signed response 07.04.22 - Email following up on confirmation of solicitors 10.05.22 - Email confirming if solicitors have been instructed and response from agent	Henry Martin, Howkins and Harrisons

		12.05.22 - Email regarding GI surveys	
		24.05.22 - Email regarding GI surveys	
		25.05.22 - Email to confirm	
		walkover survey	
		26.05.22 - Email regarding GI surveys	
		31.05.22 - Email regarding GI	
		surveys 06.06.22 - Email regarding GI	
		surveys	
		28.06.22 - Email regarding GI	
		surveys 20.07.22 - Email to agent	
		confirming that NG wish to proceed	
		with freehold acquisition 10.08.22 - Email to agent	
		regarding GI surveys.	
		23.08.22 - Phone call with agent	
		regarding GI surveys. 06.09.22 - Email to agent	
		regarding GI surveys.	
		12.09.22 - Email to agent regarding GI surveys.	
		regulating of surveys.	
		13.01.22 - Email regarding lease 16.03.22 - Email regarding lease	
		and crossings	
		06.05.22 - Telephone call	
		regarding lease 06.05.22 - Email regarding lease	
		17.06.22 - Email regarding lease	
	Severn Trent Centre	19.07.22 - Email to agent regarding terms.	
Severn Trent Water Limited	2 St John's Street Coventry	01.08.22 - Email to agent	Richard Fisher - Fisher German
water Limited	CV1 2LZ	regarding terms.	risilei Gerilian
		10.08.22 - Issuing amended terms to agent.	
		16.08.22 - Chaser to agent	
		regarding terms. 17.08.22 - Email to agent	
		regarding terms.	
		24.08.22 - Email to agent regarding terms.	
		regarding terms.	
	Bryncolyn	12.01.22 - Letter issuing terms	
	Bryncelyn, Tanyrhiw Farm,	20.01.22 - Email regarding lease 25.01.22 - Email regarding lease	
Mr D G H Jones &	Cilfrew,	28.02.22 - Email regarding lease	Jeremy Liley,
Mr I D J Jones	Neath, Neath Port Talbot	09.03.22 - Email regarding lease 23.03.22 - Meeting with agent and	John E Jeremy
	SA10 8NF	landowner to discuss lease	
		07.07.22 - Issuing terms to agent	
		for access easement.	

		08.07.22 - Email to agent	
		regarding terms.	
		19.07.22 - Email to agent	
		regarding terms. 25.07.22 - Email to agent	
		regarding easement.	
		27.07.22 - Email to agent	
		regarding terms.	
		10.08.22 - Email to agent	
		regarding terms.	
		20.04.22 - Letter issuing terms	
		20.04.22 - Email issuing terms	
		20.04.22 - Email discussing terms 26.04.22 - Email discussing terms	
		27.04.22 - Email to set up meeting	
		10.05.22 - Email to set up meeting	
		16.05.22 - Phone call to discuss	
		lease	
		16.05.22 - Email to provide	
		additional information of WGNP	
		20.05.22 - Email to discuss	
		drainage	
		26.05.22 - Email regarding	
		walkover survey	
		26.05.22 - Phone call to discuss	
		walkover survey 07.06.22 - Email to discuss	
		walkover survey and lease	
		09.06.22 - Email regarding lease	
	Plas Y Waun Farm,	site	
Mr D G Jones and	Plas Road,	23.06.22 - Email regarding lease	Andrew Thomas,
Mrs C Jones	Rhos, Pontardawe,	site.	Herbert R
inis C Jones	Neath	26.06.22 - Email to agent	Thomas
	SA8 3HD	regarding terms.	
		06.07.22 - Email to agent	
		regarding terms. 19.07.22 - Email to agent	
		regarding terms.	
		01.08.22 - Email to agent	
		regarding terms.	
		03.08.22 - Email to agent	
		regarding terms.	
		09.08.22 - Email to agent	
		regarding terms.	
		15.08.22 - Email to agent regarding terms.	
		16.08.22- Site meeting to discuss	
		compound area.	
		19.08.22 - Phone call with agent	
		regarding site visit.	
		19.08.22 - Email to agent	
		regarding alternative compound	
		area. 22.08.22 - Email to agent	
		ZZ.00.ZZ Z LITIATI to agent	

		regarding compound area.	
		26.08.22 - Email to agent issuing new terms for compound area. 30.08.22 - Email to agent regarding voluntary agreement. 31.08.22 - Email to agent regarding voluntary agreement. 02.09.22 - Email to agent regarding voluntary agreement. 16.09.22 - Email to agent regarding voluntary agreement. 28.09.22 - Email to agent regarding voluntary agreement.	
Ian David Griffiths and Kathleen Mavourneen Griffiths	Pipton Farm, Three Cocks, Brecon, Powys LD3 0SH	12.01.22 - Letter issuing terms 17.03.22 - Email regarding lease 05.04.22 - Email regarding lease 09.05.22 - Email regarding lease 26.05.22 - Email regarding lease 06.06.22 - Email regarding lease 08.06.22 - Meeting with agent and landowners to discuss lease 13.06.22 - Email to issue amended terms 24.06.22 - Email to discuss terms 01.07.22 - Email to agent regarding terms for compound lease. 06.07.22 - Email to agent regarding terms for compound lease. 14.07.22 - Email to agent regarding terms for compound lease.	Matthew Nicholls, Sunderland's
National Grid Electricity Transmission plc	1 - 3 Strand, London, WC2N 5EH	09.02.22 - Email to understand extent of land to be occupied and current use 17.03.22 - Follow up email to seek confirmation and email from agent confirming party dealing with the matter 18.03.22 - Telephone message left for a call back 31.03.22 - Follow up email to seek confirmation of area 01.04.22 - Response confirming land use currently and area required for the works, including response from FG. 24.04.22 - Telephone message left for a call back to discuss project 25.04.22 - Telephone call with agent to discuss requirements and best way to document	Luke Alford - Dalcour Maclaren

27.04.22 - request for documents	
to be provided from agent	
18.05.22 - Confirmation of	
requirements including a plan.	
07.06.22 - Telephone call to	
discuss draft agreement	
09.06.22 - Issue of Heads of Terms	
10.06.22 - Acknowledgment of	
terms received	
16.06.22 - Email to confirm client	
process	
22.08.22 - Email to agent	
regarding compound.	
24.08.22 - Email to agent	
regarding compound.	
regarding composition	